DRAWING LIST

DA00.00	COVER SHEET	Α
DA00.01	DEVELOPMENT SUMMARY	Α
DA00.05	EXISTING SITE PLAN	Α
DA00.06	PROPOSED SITE PLAN	Α
DA01.01	BASEMENT 2 (FORT. ST) & GROUND / LEVEL 01 (L. EDWARD ST)	Α
DA01.03	BASEMENT 1 (FORT. ST) & LEVEL 02 (L. EDWARD ST)	Α
DA01.04	GROUND / LEVEL 01 (FORT. ST) & LEVEL 03 (L. EDWARD ST)	Α
DA01.05	LEVEL 04 (L. EDWARD ST)	Α
DA01.06	LEVEL 02 (FORT. ST) & LEVEL 05 (L. EDWARD ST)	Α
DA01.07	LEVEL 03 (FORT ST.) & LEVEL 06 (L. EDWARD ST)	Α
DA01.08	LEVEL 04 (FORT ST.) & LEVEL 07 (L. EDWARD ST)	Α
DA01.09	LEVEL 05 (FORT ST.) & LEVEL 08 (L. EDWARD ST)	Α
DA01.10	LEVEL 06 (FORT ST.) & LEVEL 09 (L. EDWARD ST)	Α
DA01.11	LEVEL 07 (FORT ST.) & LEVEL 10 (L. EDWARD ST)	Α
DA01.12	LEVEL 08 (FORT. ST) & LEVEL 11 (L. EDWARD ST)	Α
DA01.13	LEVEL 09 (FORT ST.) & LEVEL 12 (L. EDWARD ST)	Α
DA01.14	LEVEL 10 (FORT ST.) & LEVEL 13 (L. EDWARD ST)	Α
DA01.15	LEVEL 11 (FORT ST.) & LEVEL 14 (L. EDWARD ST)	Α
DA01.16	LEVEL 12 (FORT. ST) & LEVEL 15 (L. EDWARD ST)	Α
DA01.17	LEVEL 13 (FORT ST.) & ROOF (L. EDWARD ST)	Α
DA01.18	LEVEL 14 (FORT. ST)	Α
DA01.19	LEVEL 15 (FORT. ST)	Α
DA01.20	ROOF LEVEL (FORT. ST)	Α
DA02.01	NORTH ELEVATION	Α
DA02.02	EAST & WEST ELEVATION	Α
DA02.03	SOUTH ELEVATION	Α
DA02.04	INTERNAL ELEVATIONS	Α
DA03.01	SECTION A	Α
DA03.02	SECTION B & C	Α
DA03.03	SECTION D	Α
DA04.01	TYPICAL FACADE SECTIONS	Α
DA06.10	COMMUNAL AMENITY, LANDSCAPING & SITE COVER	Α
DA06.11	GFA	Α

DEVELOPMENT APPLICATION

Revisions A 26.07.2024 DEVELOPMENT APPLICATION CZ FORTESCUE STREET

COVER SHEET

Project No 223117 Author CZ Scale: @ A3

DA00.00

rothelowman

BCC DS LODGED

31/07/2024

APPLICATION REF

A006580091

DEVELOPMENT STATISTICS

PROPERTY ADDRESS LOCAL AUTHORITY

25 FORTESCUE ST SPRING HILL BRISBANE CITY COUNCIL

SP222696, BUP106771, RP45306 & RP40456 LOT PLAN

EXISTING SITE AREA

2,666m²

2,666m² (INCL. LAND DEDICATION) PROPOSED SITE AREA

ZONING

ZONE NEIGHBOURHOOD PLAN

MIXED-USE (INNER CITY PRECINCT) SPRING HILL NEIGHBOURHOOD PLAN

DEVELOPMENT SUMMARY - TOWER 1 SOCIAL HOUSING (FORT. ST) APARTMENTS LEVEL No. 1 BEDS No. 2 BEDS No. 3 BEDS TOTAL LEVEL 02 - PODIUM (FORT ST.) LEVEL 03 (FORT. ST) LEVEL 04 (FORT. ST) 0 9 LEVEL 05 (FORT. ST) LEVEL 06 (FORT. ST) LEVEL 07 (FORT. ST) 0 LEVEL 08 (FORT. ST) TYPICAL LEVEL 09 (FORT ST.) 0 6 LEVEL 10 (FORT ST.) 0 6 LEVEL 11 (FORT. ST) 0 6 LEVEL 12 (FORT ST.) LEVEL 13 (FORT. ST) LEVEL 14 (FORT. ST)

74

64.3%

39

APARTMENT MIX - TOWER 1 2 BED

33.9%

115

TOTAL

100%

1.7%

PARKING SCHEDULE							
	PROPOSED CARPARKING						
LEVEL	RESIDENTIAL	VISITOR	COMMERCIAL	TOTAL			
BASEMENT 2 (FORT. ST)	20	25	0	45			
BASEMENT 1 (FORT. ST)	57	0	0	57			
GROUND / LEVEL 01 (FORT. ST)	0	13	0	13			
	77	38	0	115			

BINS - REFUSE				
BIN TYPE TOTAL				
BIN GENERAL 29				
BIN RECYCLING	29			

BIKE PARKING					
LEVEL RESIDENTIAL BIKE VISITOR BIKE					
BASEMENT 2 (FORT. ST)	81	30			
BASEMENT 1 (FORT. ST)	171	0			
GROUND / LEVEL 01 (FORT. ST)	0	33			
TOTAL	252	63			

DEVELOPMENT SUMMARY - TOWER 2 AFFORDABLE HOUSING (L. EDWARD ST)						
		APARTI	MENTS			
LEVEL	No. STUDIO	No. 1 BEDS	No. 2 BEDS	No. 3 BEDS	TOTAL	
LEVEL 03 (L. EDWARD ST)	0	1	2	2	5	
LEVEL 04 (L. EDWARD ST)	2	6	3	0	11	
LEVEL 05 (L. EDWARD ST)	2	6	3	0	11	
LEVEL 06 (L. EDWARD ST)	2	6	3	0	11	
LEVEL 07 (L. EDWARD ST)	2	6	3	0	11	
LEVEL 08 (L. EDWARD ST)	2	6	3	0	11	
LEVEL 09 (L. EDWARD ST)	2	6	3	0	11	
LEVEL 10 (L. EDWARD ST)	2	6	3	0	11	
LEVEL 11 (L. EDWARD ST)	2	6	3	0	11	
LEVEL 12 (L. EDWARD ST)	2	6	3	0	11	
LEVEL 13 (L. EDWARD ST)	2	6	3	0	11	
LEVEL 14 (L. EDWARD ST)	2	6	3	0	11	
LEVEL 15 (L. EDWARD ST)	2	6	3	0	11	
	24	73	38	2	137	
APARTMENT MIX - TOWER 2						
	STUDIOS	1 BED	2 BED	3 BED	TOTAL	
	47.50/	50.00/	07.70/	4.50/	4000	

17.5%

53.3%

27.7%

1.5%

BCC DS LODGED

31/07/2024

APPLICATION REF

A006580091

DEVELOPMENT APPLICATION

Revisions A 29.07.2024 DEVELOPMENT APPLICATION CZ

FORTESCUE STREET

DEVELOPMENT SUMMARY

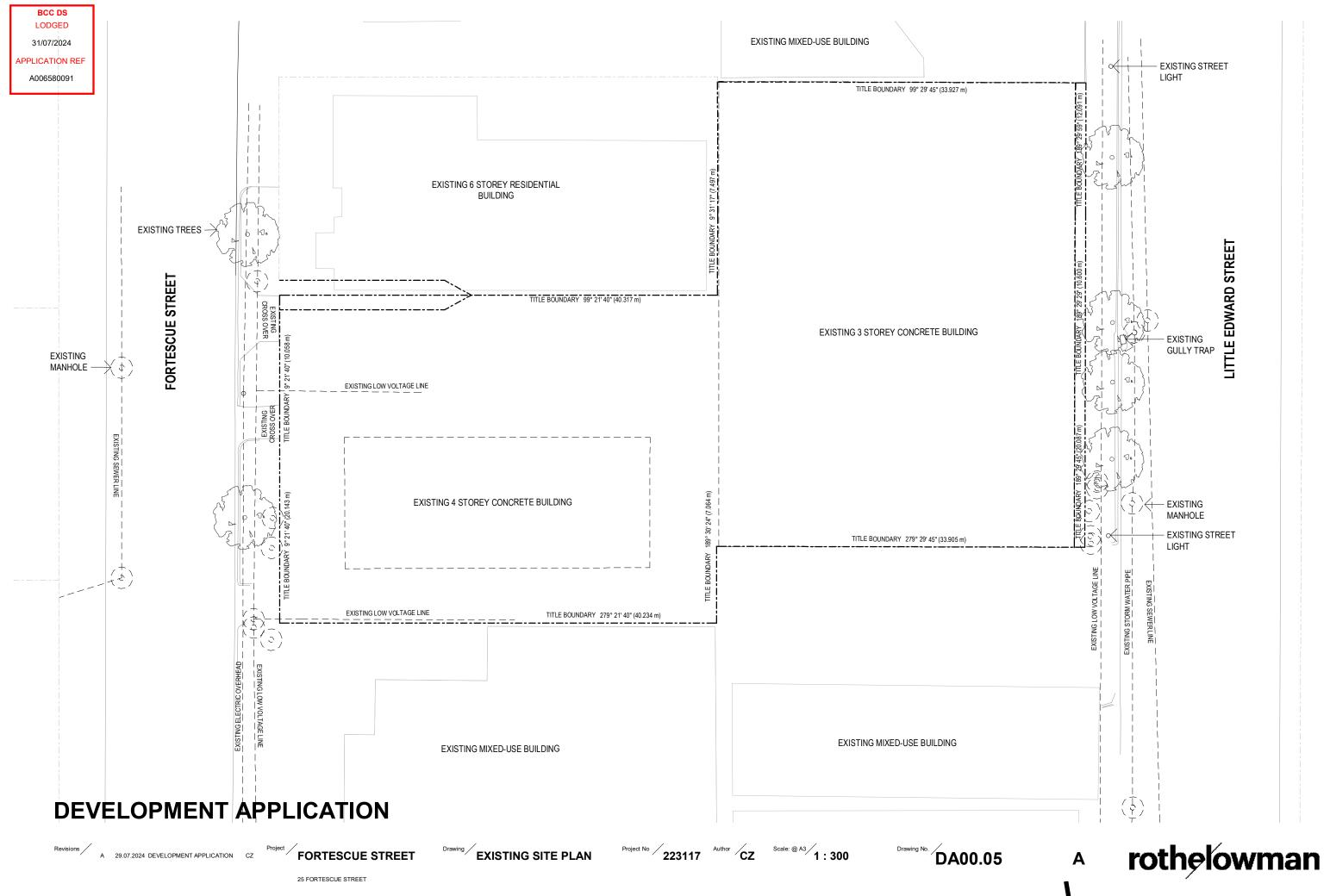
Project No 223117 Author AMY Scale: @ A3

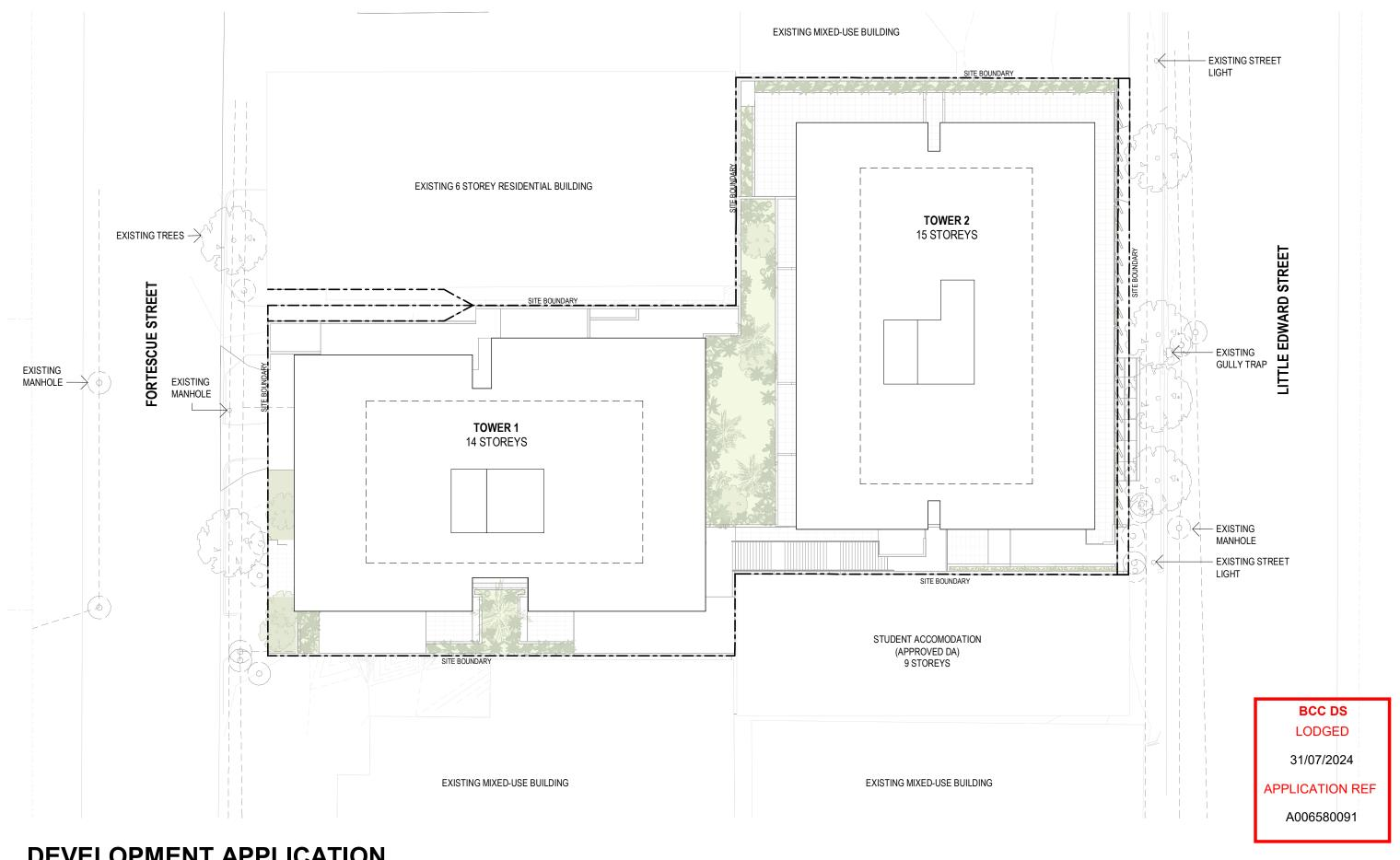


DA00.01

rothelowman

25 FORTESCUE STREET



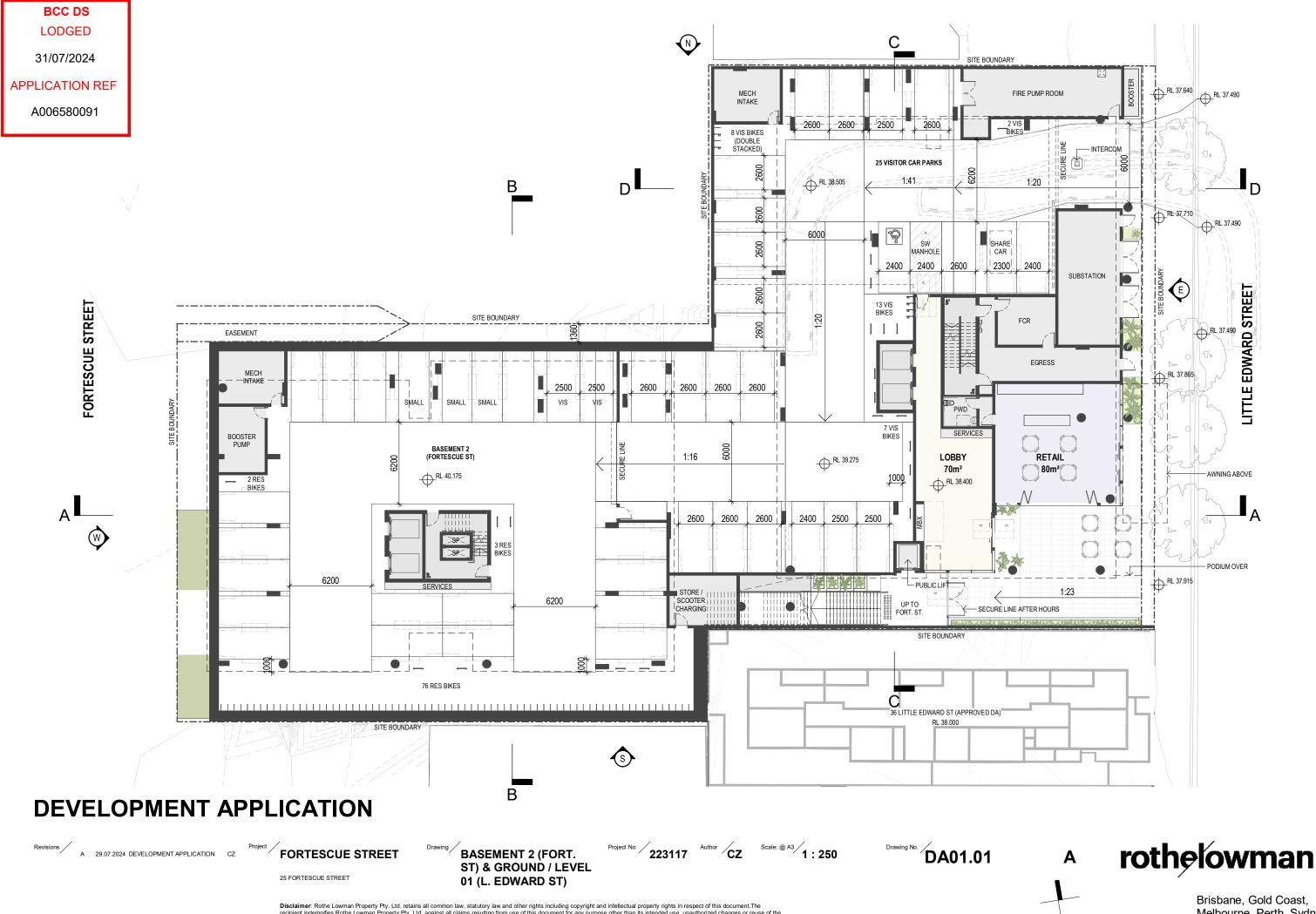


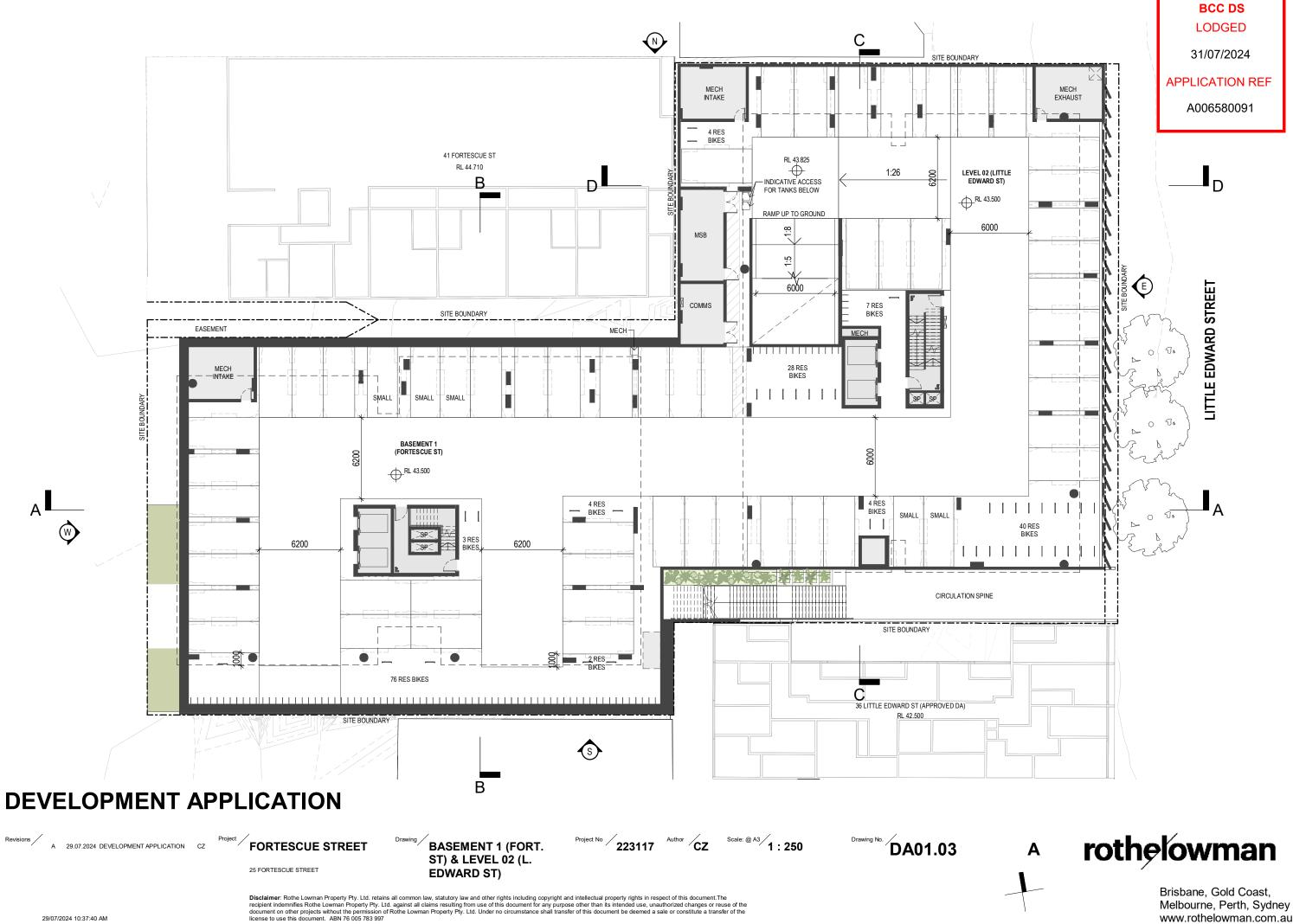
DEVELOPMENT APPLICATION

PROPOSED SITE PLAN Project No 223117 Author CZ Scale: @ A3 1 : 300 Revisions A 29.07.2024 DEVELOPMENT APPLICATION CZ FORTESCUE STREET **DA00.06**

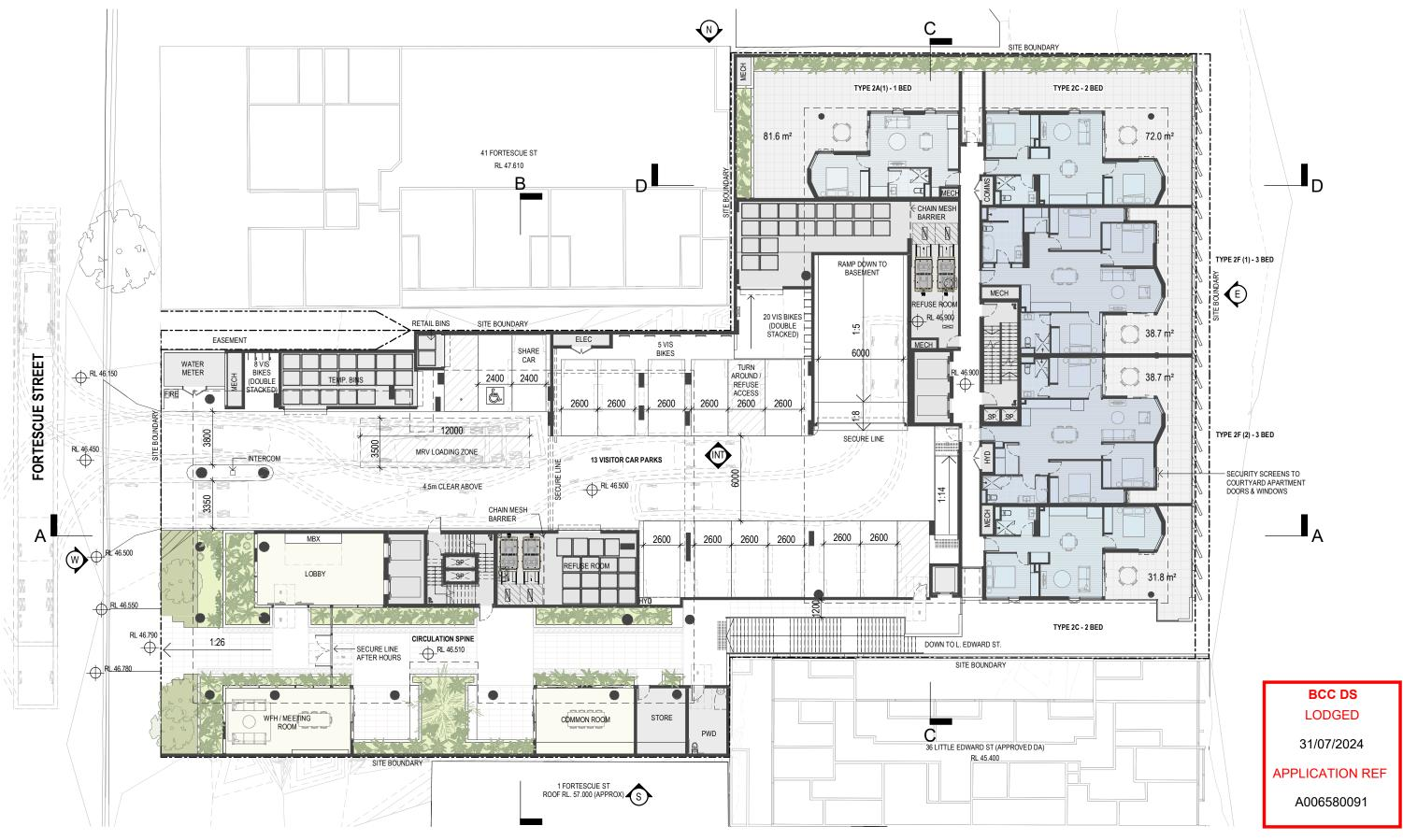
rothelowman

Disclaimer: Rothe Lowman Property Pty. Ltd. retains all common law, statutory law and other rights including copyright and intellectual property rights in respect of this document. The recipient indemnifies Rothe Lowman Property Pty. Ltd. against all claims resulting from use of this document for any purpose other than its intended use, unauthorized changes or reuse of the document on other projects without the permission of Rothe Lowman Property Pty. Ltd. Under no circumstance shall transfer of this document be deemed a sale or constitute a transfer of the license to use this document. ABN 76 005 783 997





www.rothelowman.com.au

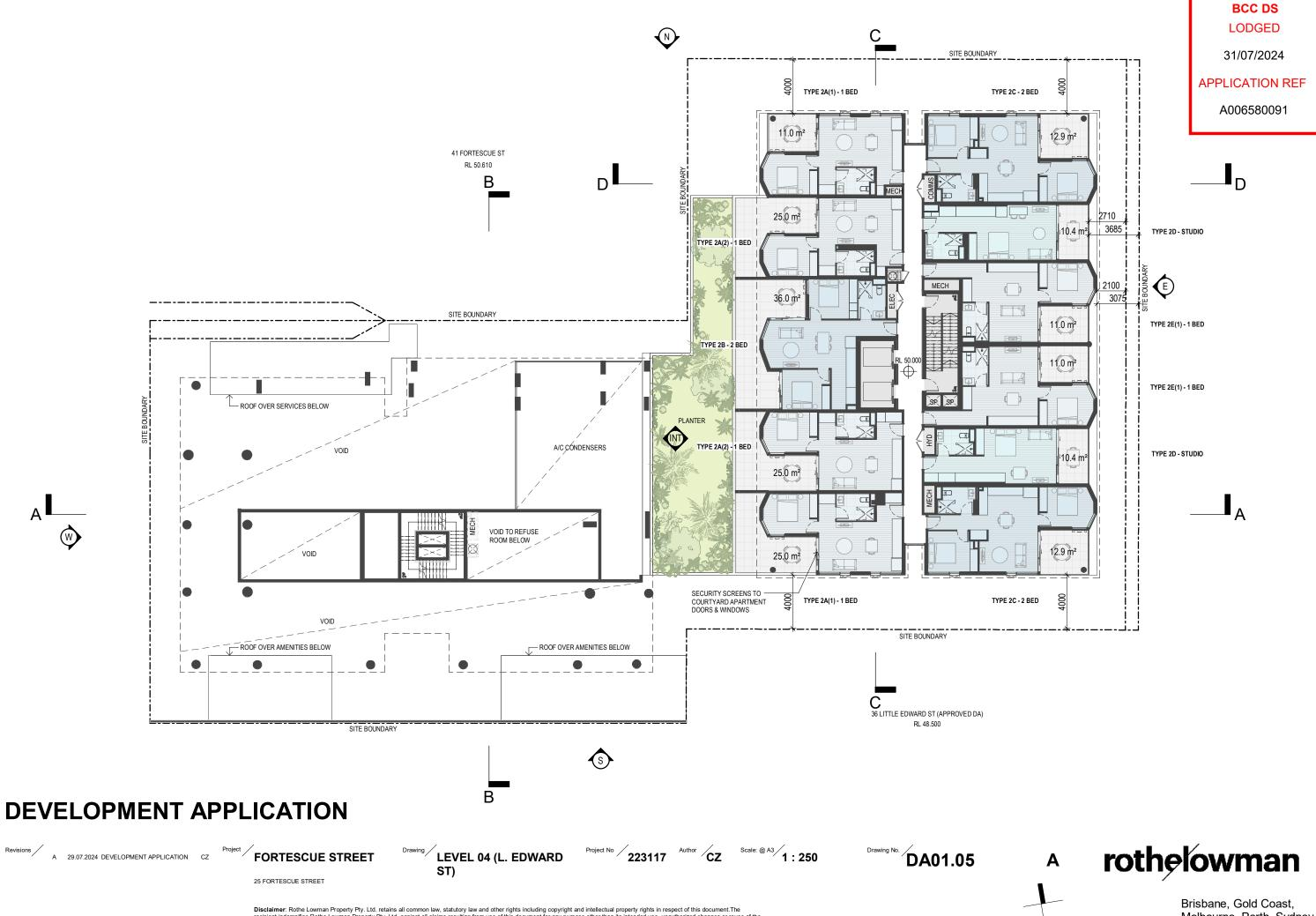


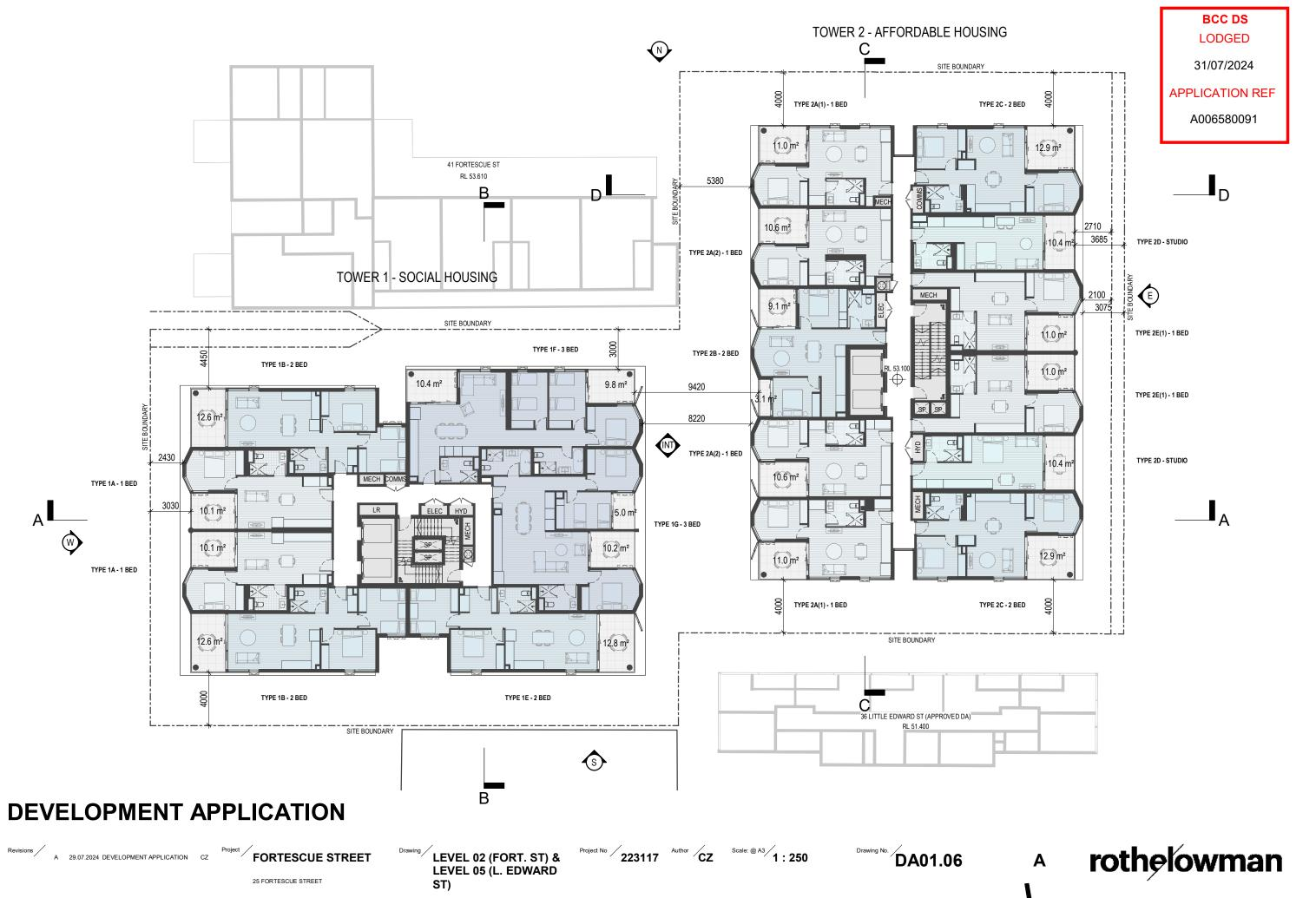
DEVELOPMENT APPLICATION

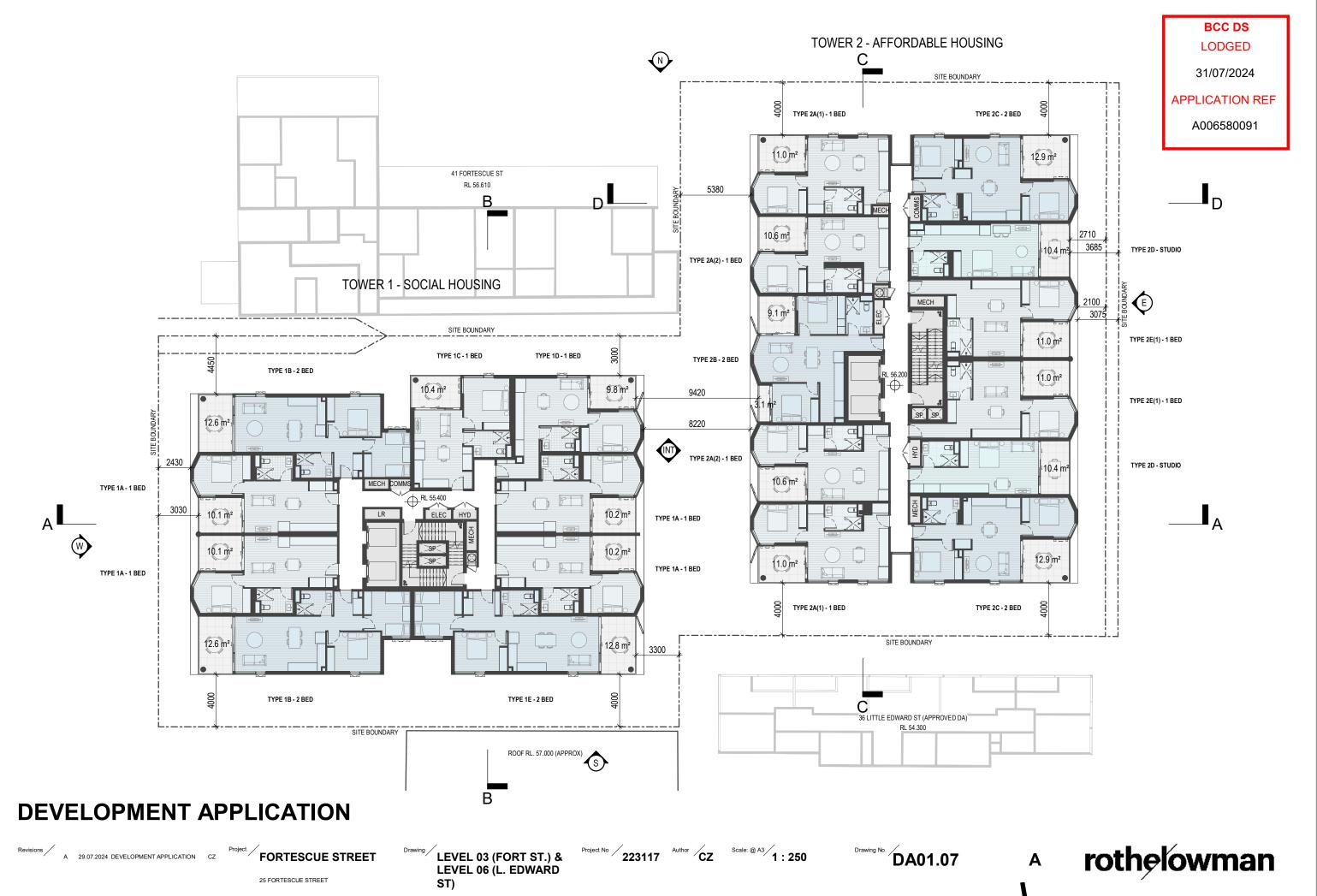
Project No 223117 Author CZ Scale: @ A3 1 : 250 Revisions A 29.07.2024 DEVELOPMENT APPLICATION CZ FORTESCUE STREET **DA01.04** GROUND / LEVEL 01 (FORT. ST) & LEVEL 03 (L. EDWARD ST) Disclaimer: Rothe Lowman Property Pty. Ltd. retains all common law, statutory law and other rights including copyright and intellectual property rights in respect of this document. The recipient indemnifies Rothe Lowman Property Pty. Ltd. against all claims resulting from use of this document for any purpose other than its intended use, unauthorized changes or reuse of the document on other projects without the permission of Rothe Lowman Property Pty. Ltd. Under no circumstance shall transfer of this document be deemed a sale or constitute a transfer of the license to use this document. ABN 76 005 783 997

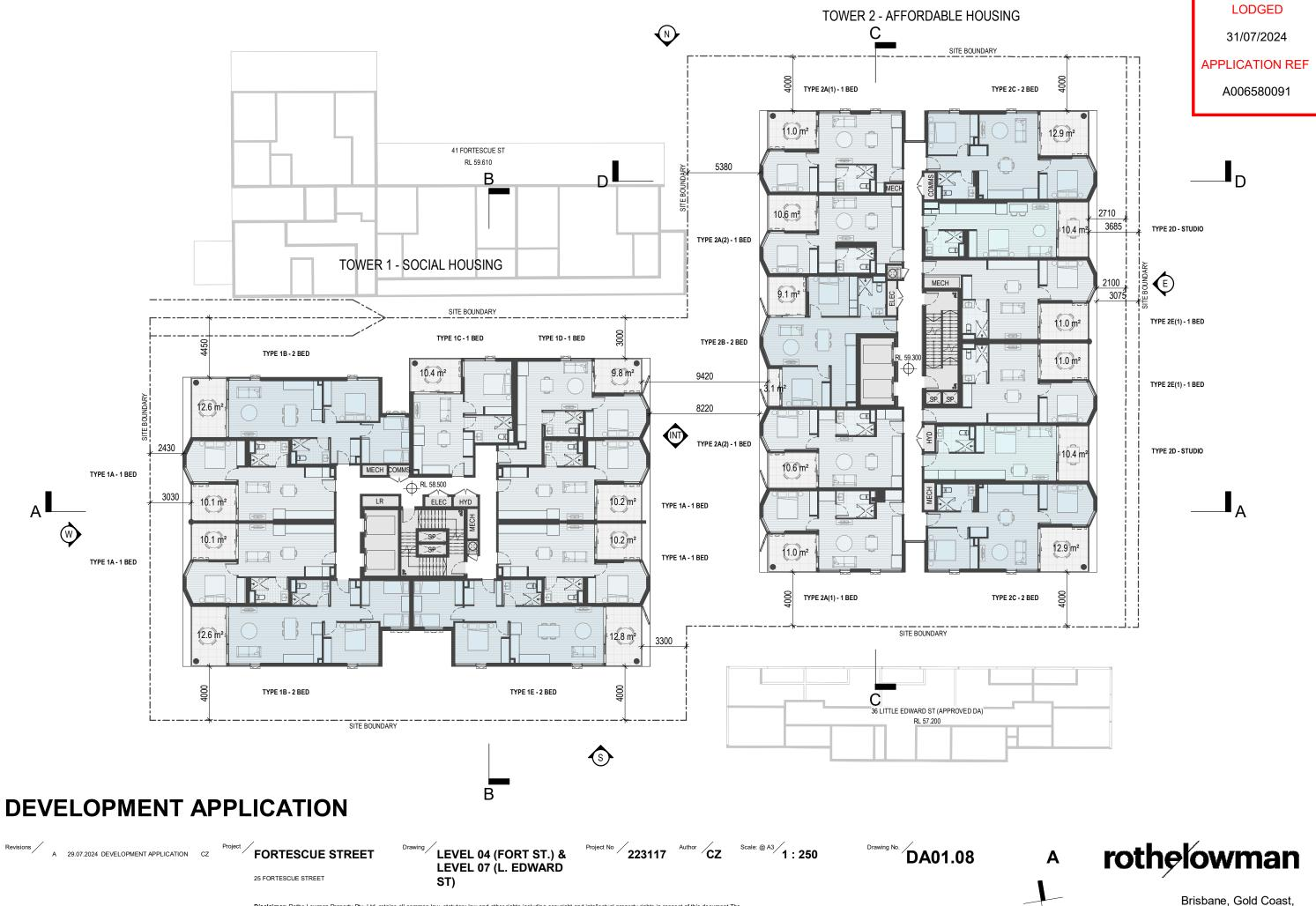






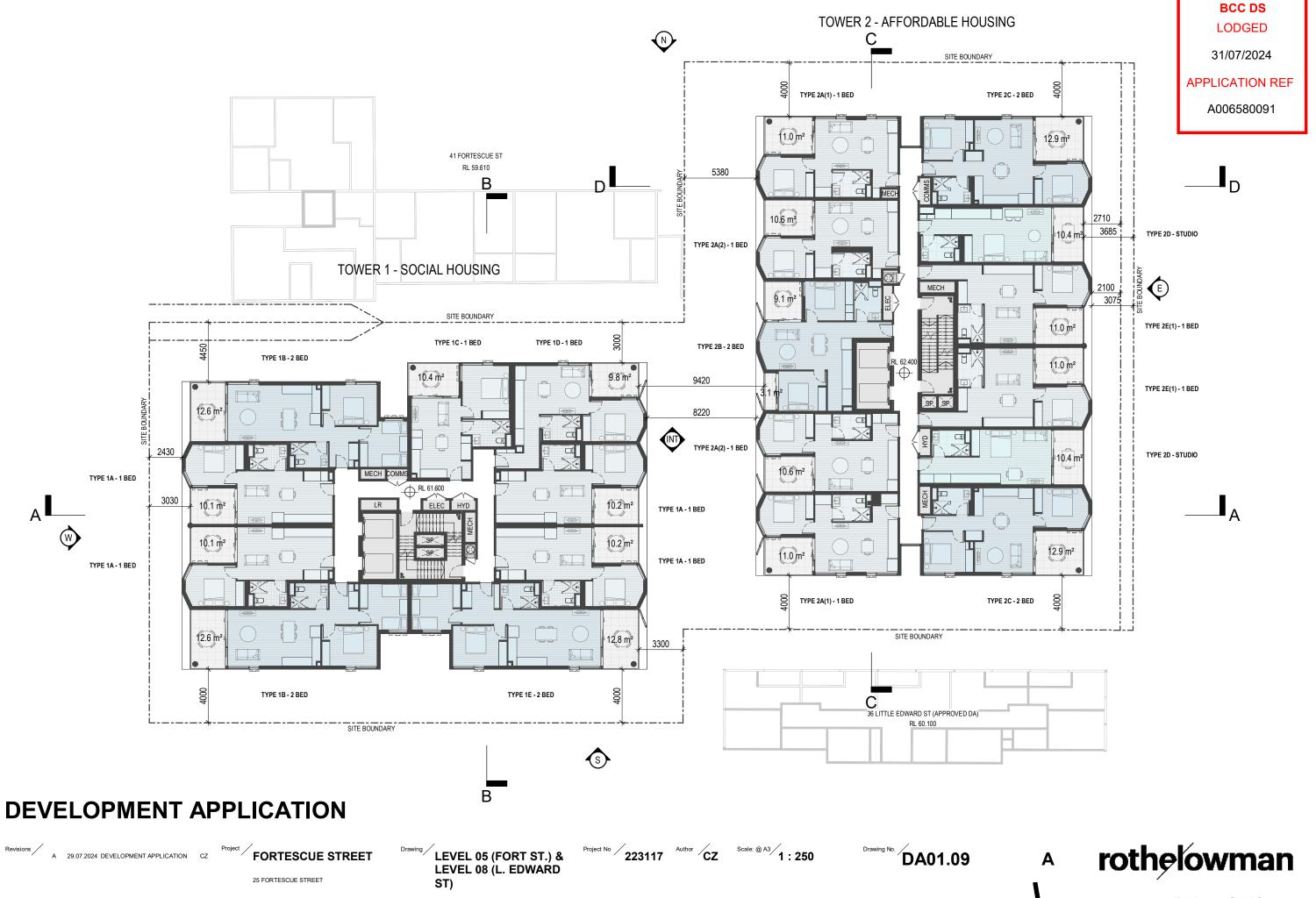




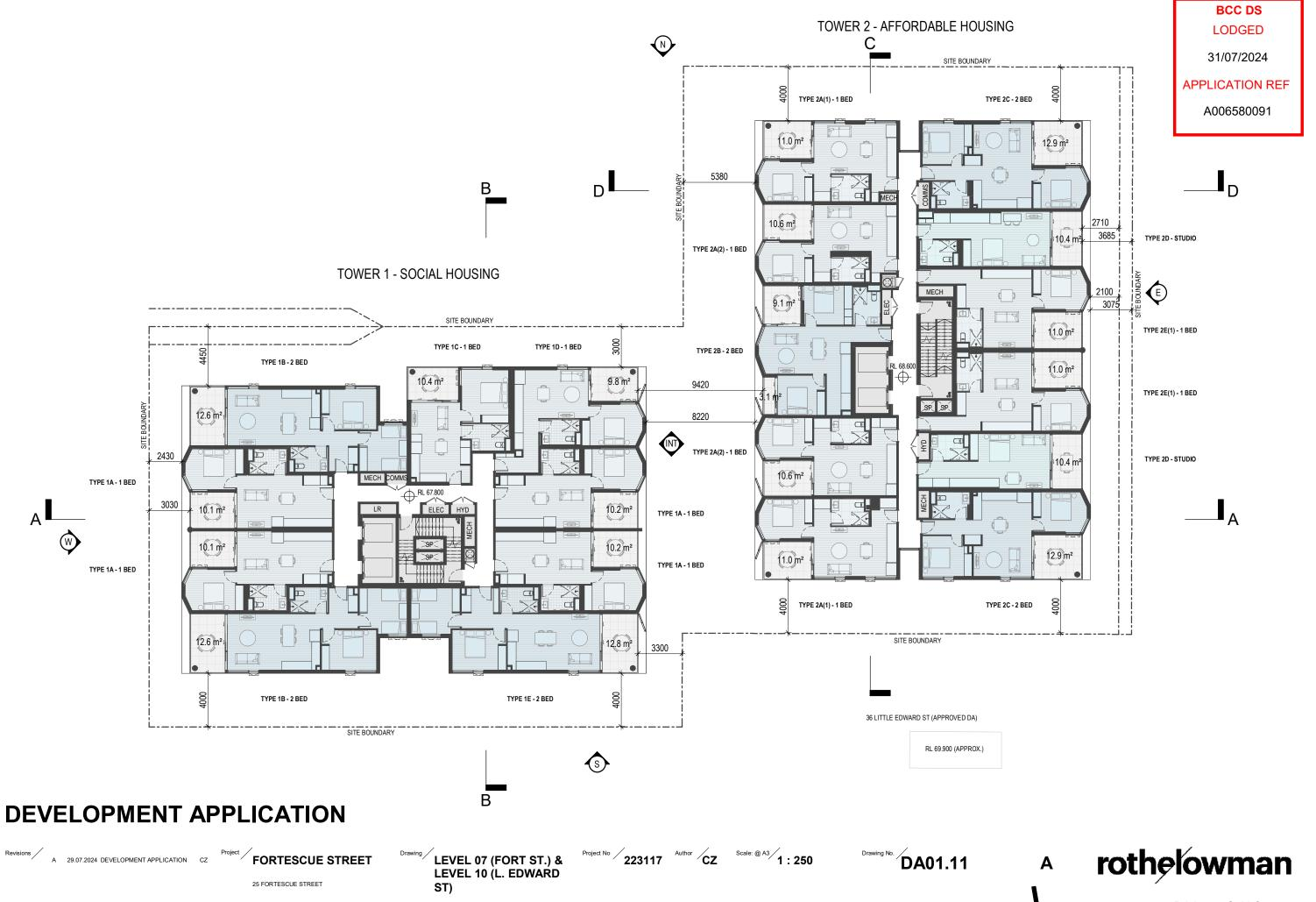


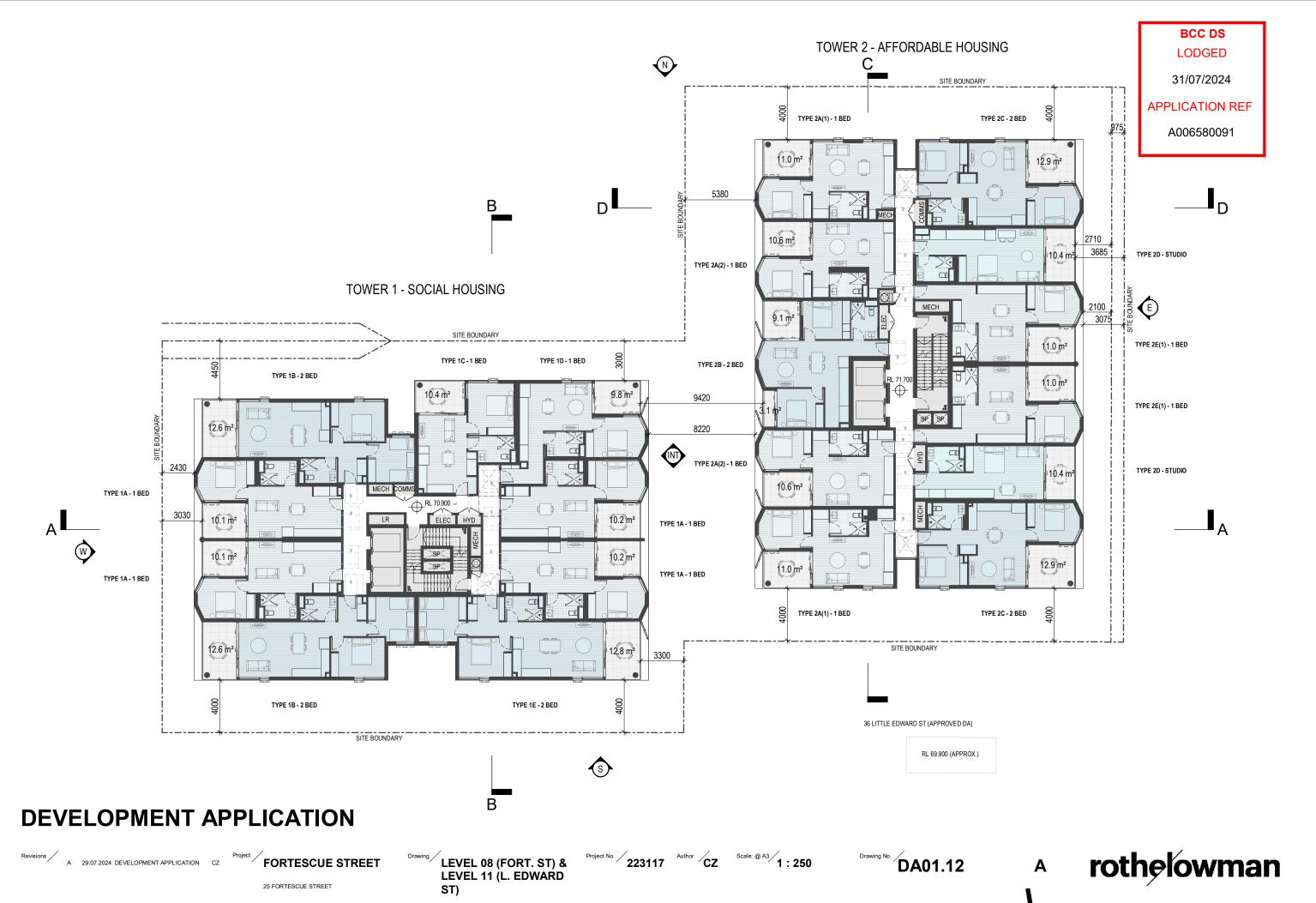
Brisbane, Gold Coast, Melbourne, Perth, Sydney www.rothelowman.com.au

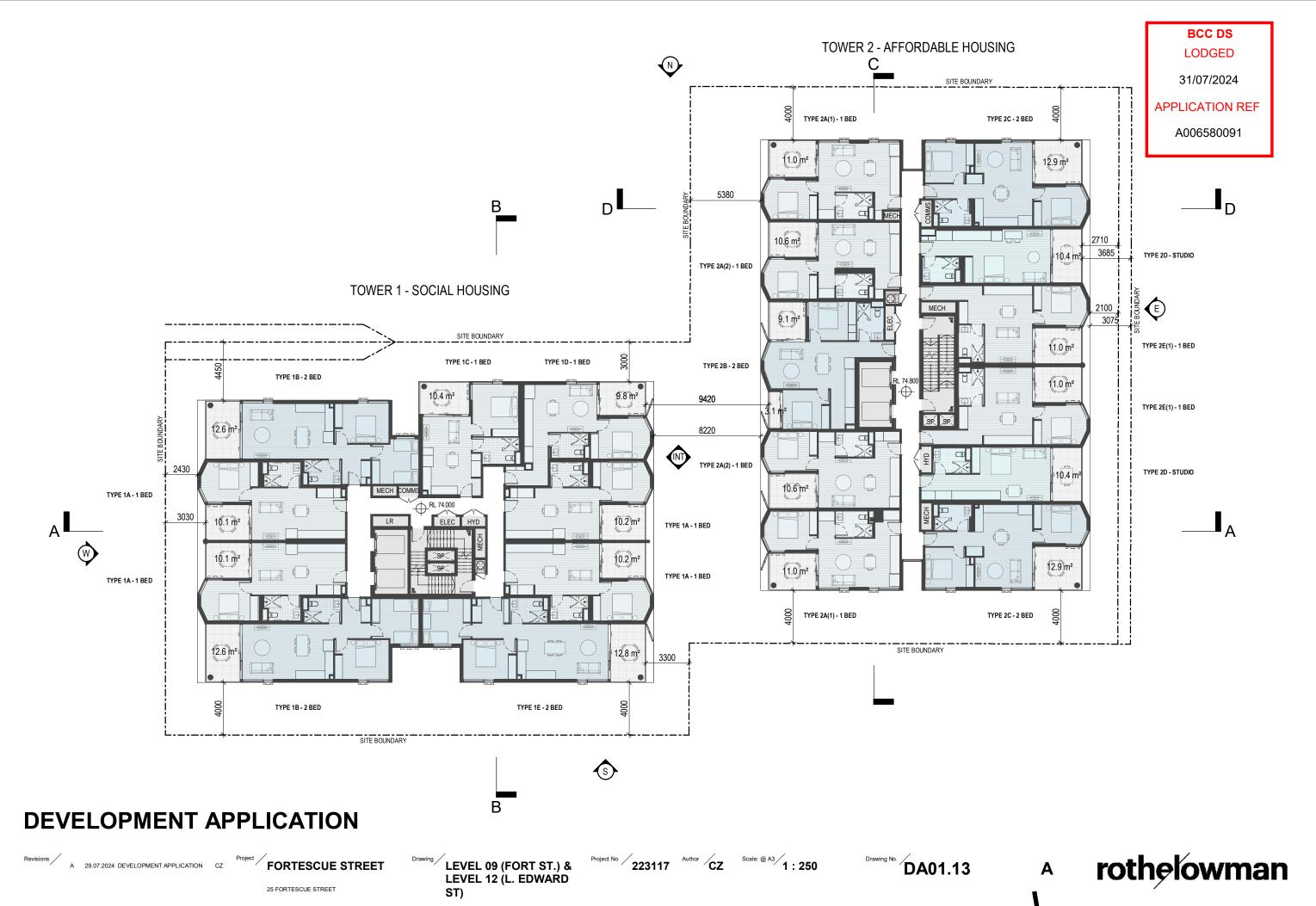
BCC DS

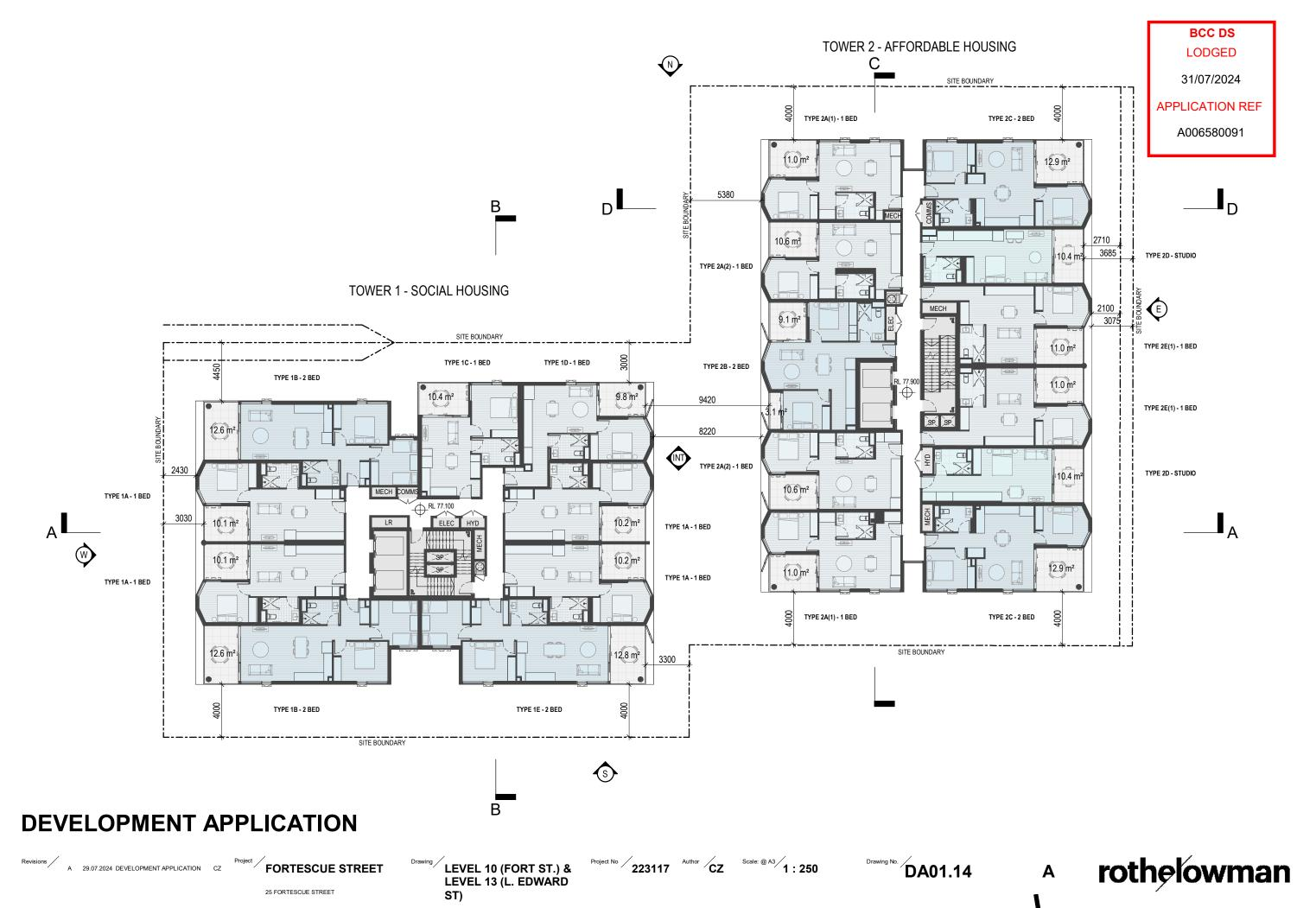


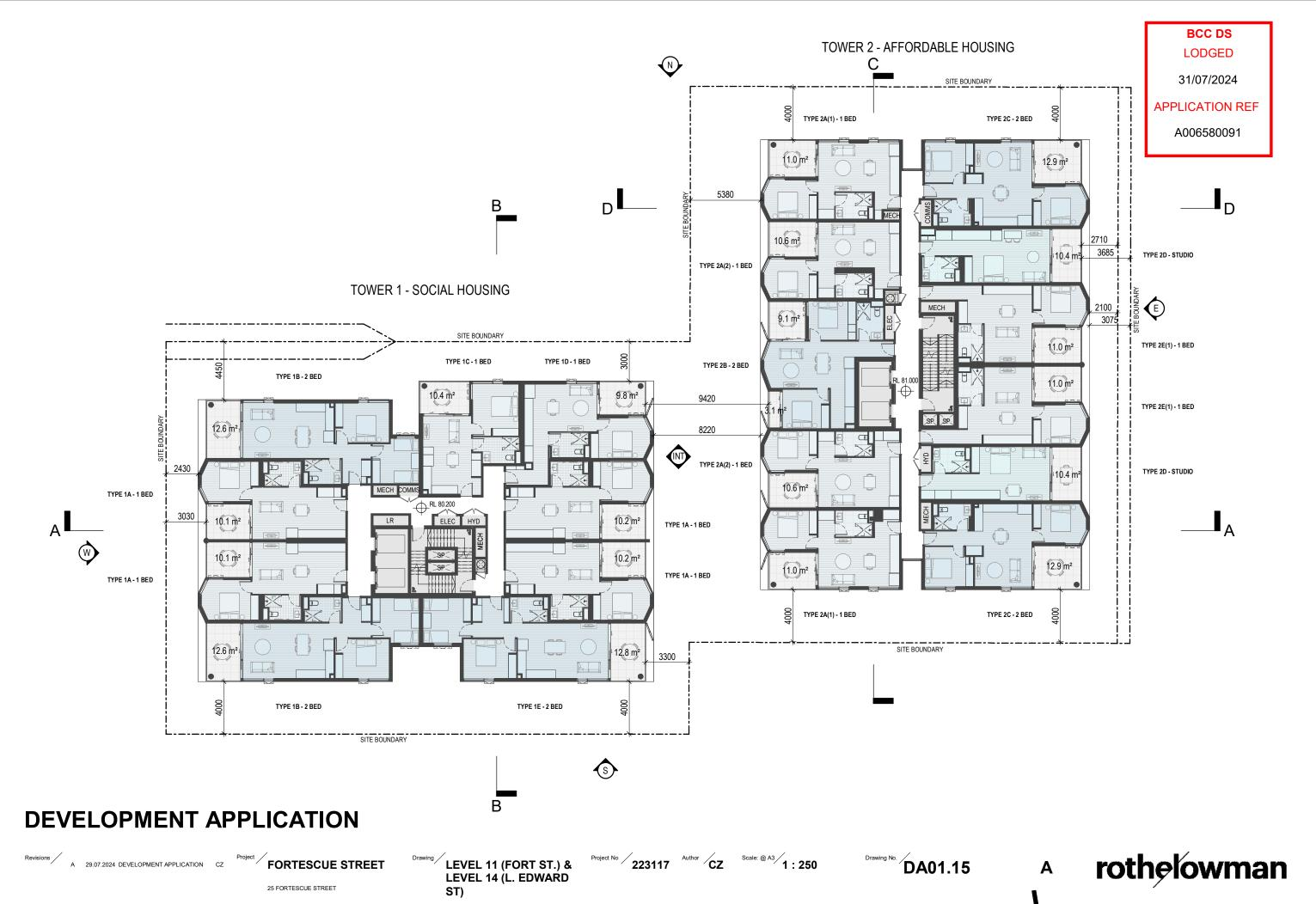


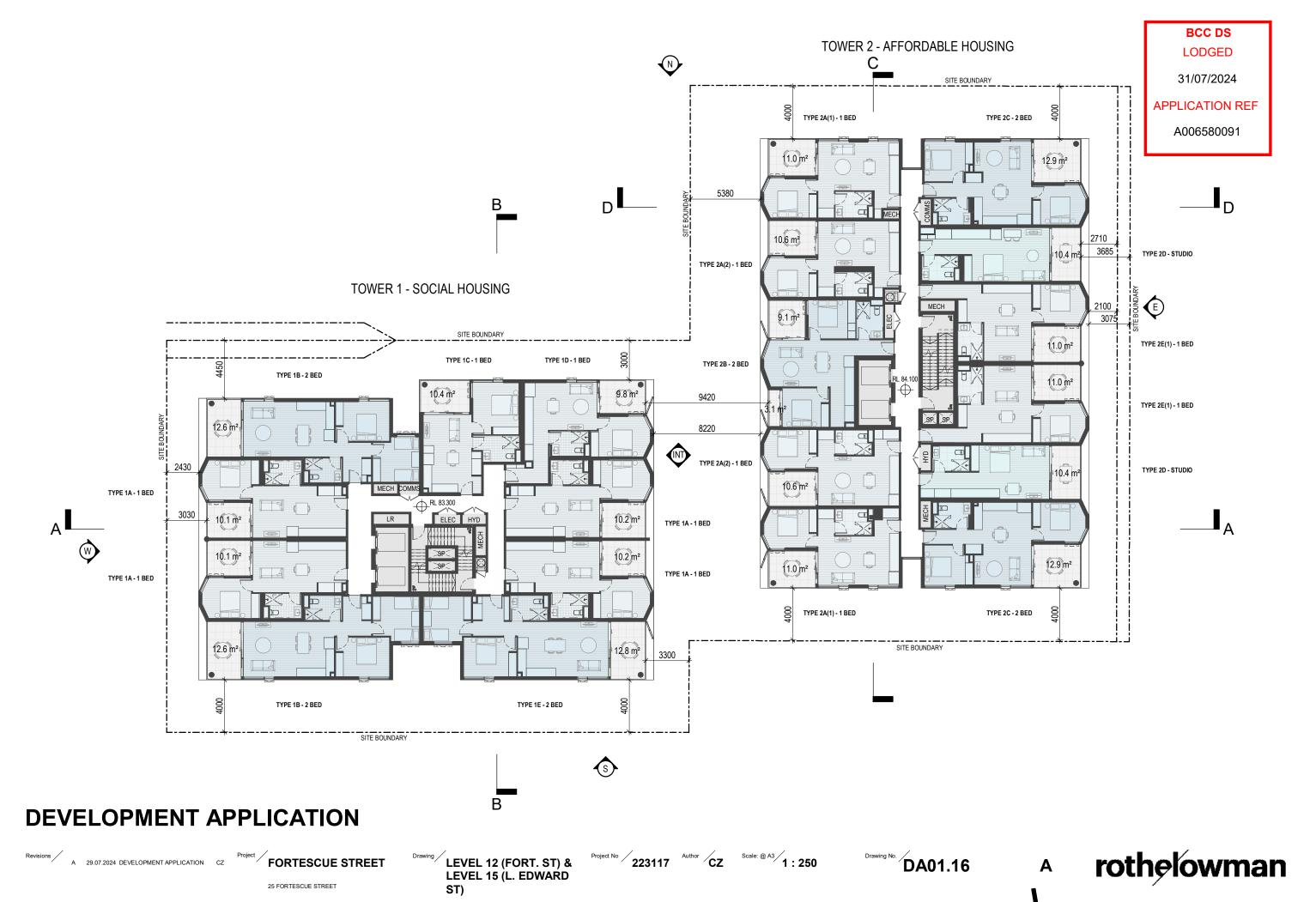


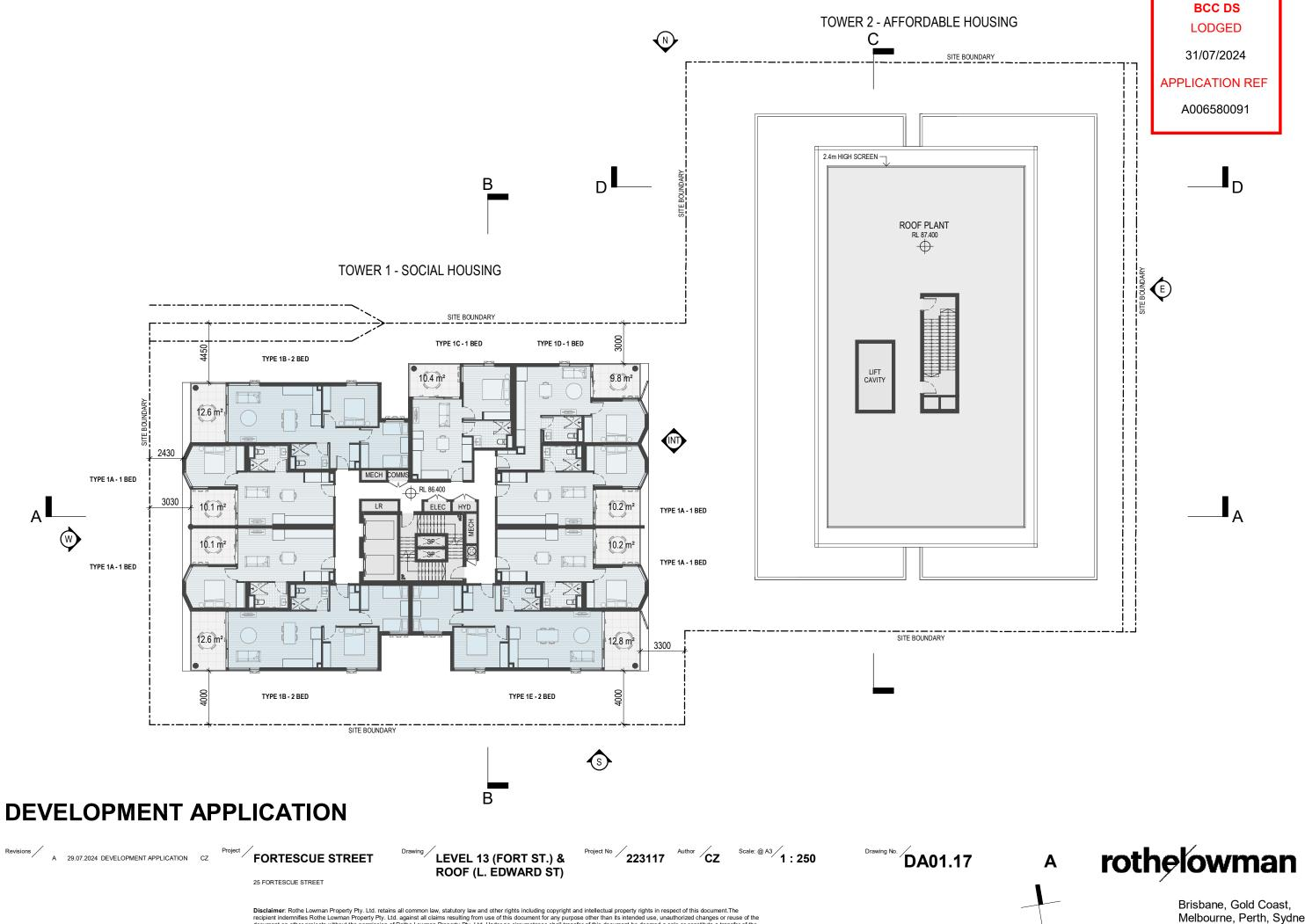


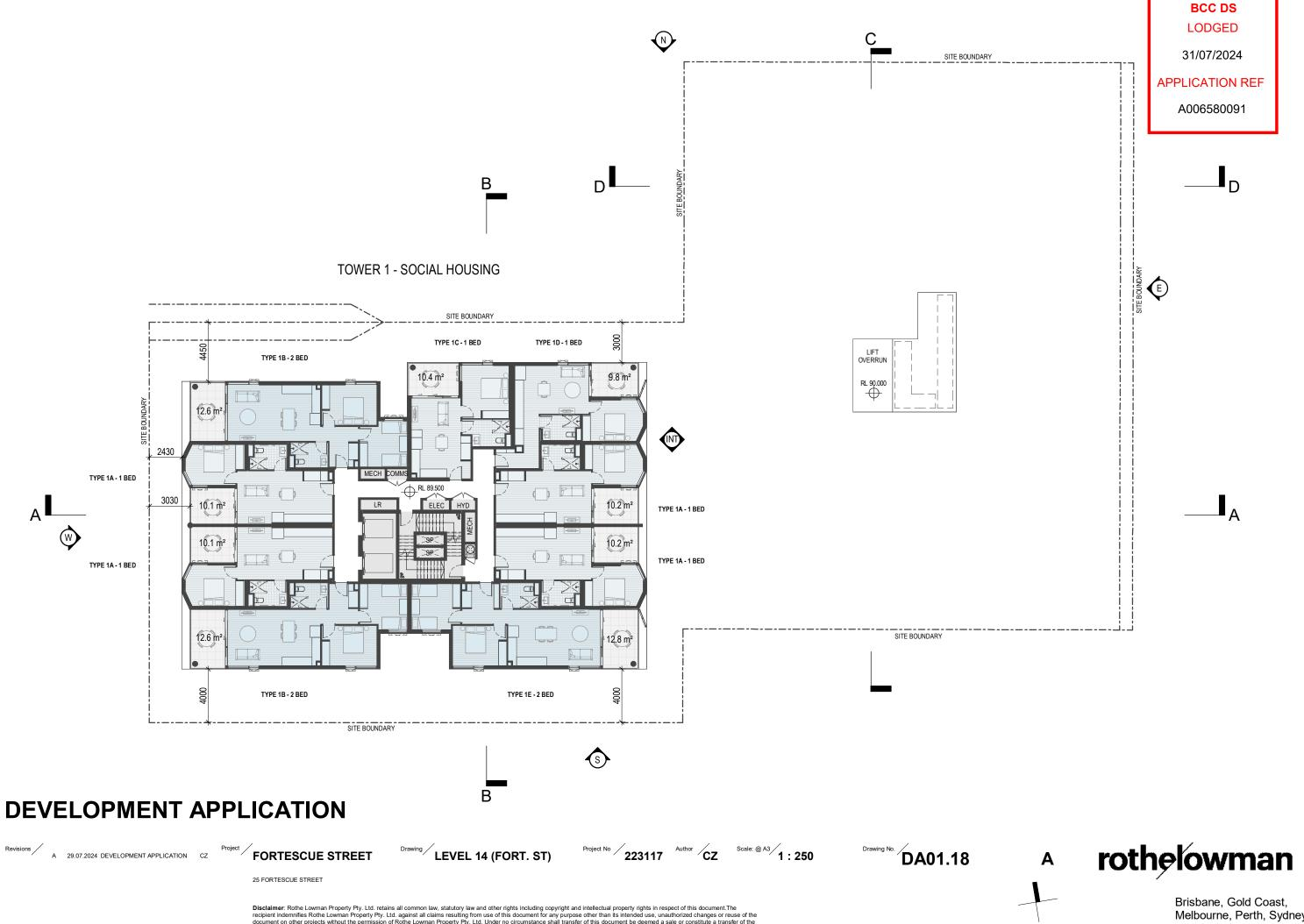


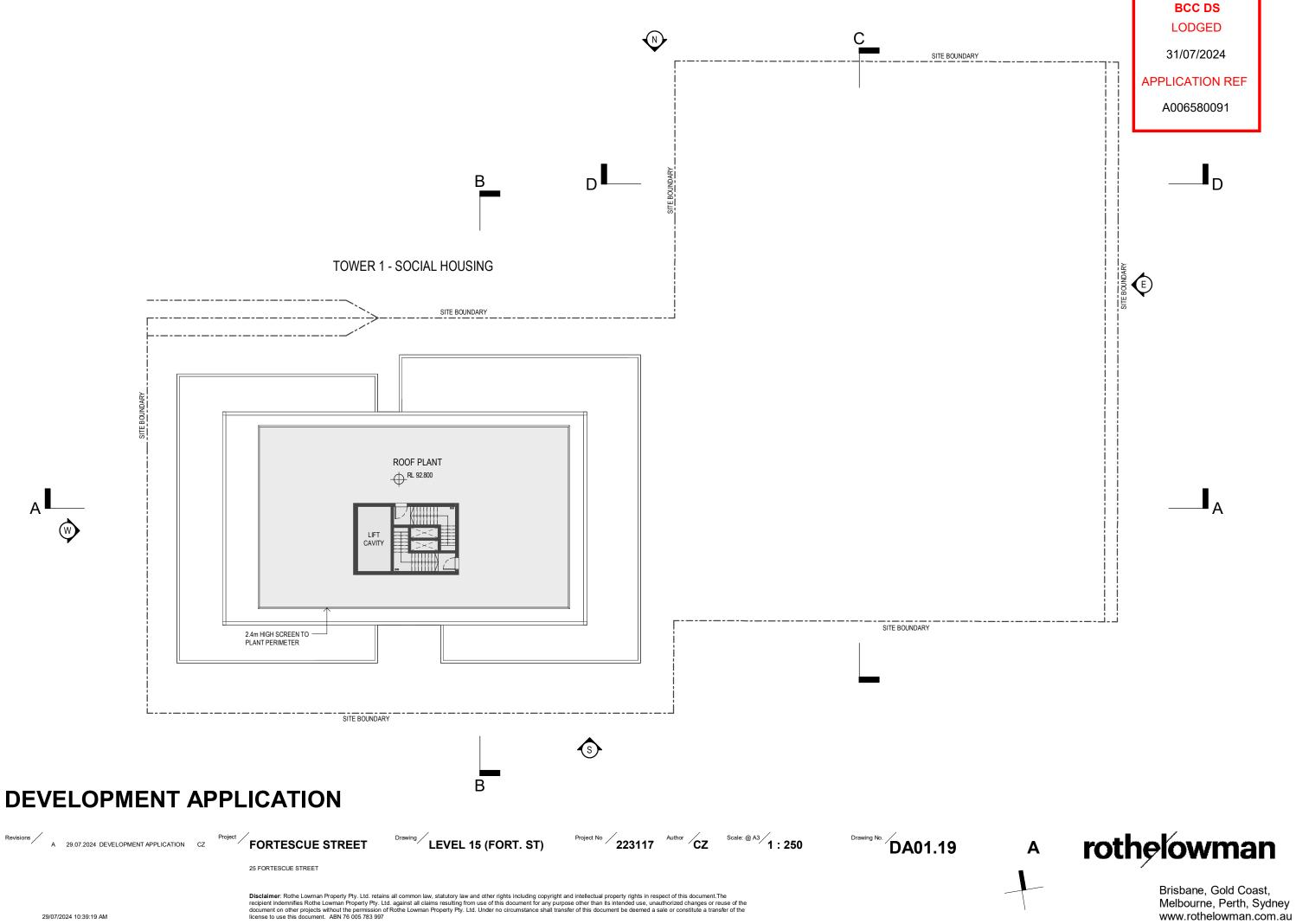


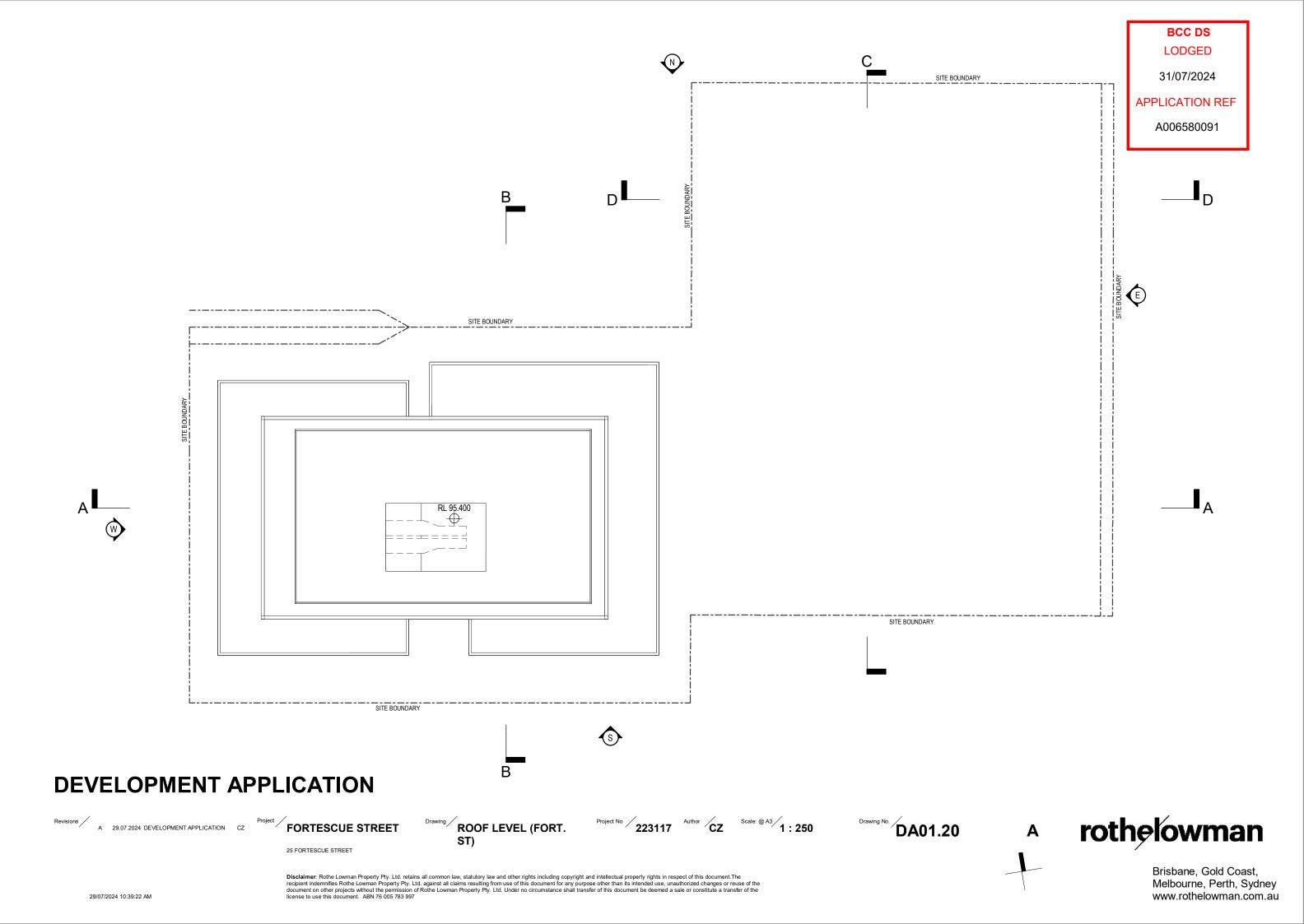










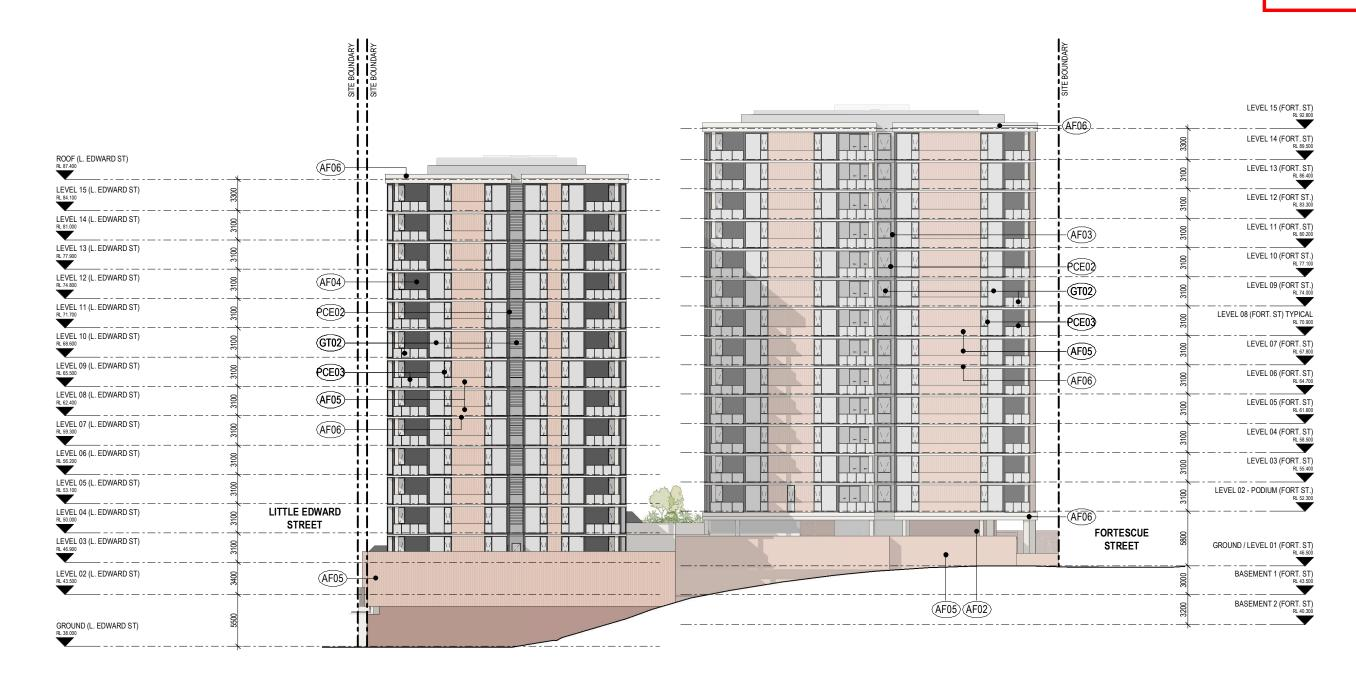


MATERIAL LEGEND					
AF01	APPLIED FINISH 01 - LIGHT	BAL01	BALUSTRADE TYPE 01 - PALISADE		
AF02	APPLIED FINISH 02 - DARK BROWN	BAL02	BALUSTRADE TYPE 02 - GLAZED		
AF03	APPLIED FINISH 03 - LIGHT GREY				
AF04	APPLIED FINISH 04 - MID GREY	SCR01	SCREEN FINISH TYPE 01 - PERFORATED SCREEN		
AF05	APPLIED FINISH 05 - LIGHT BROWN	SCR02	SCREEN FINISH TYPE 02 - HORIZONTAL SCREEN		
AF06	APPLIED FINISH 06 - WHITE				
		GT01	GLAZING TYPE 01 - CLEAR		
PCE01	POWDERCOAT TYPE 01 - BRONZE	GT02	GLAZING TYPE 02 - LIGHT GREY		
PCE02	POWDERCOAT TYPE 02 - LIGHT GREY				
PCE03	POWDERCOAT TYPE 03 - DARK GREY				

31/07/2024

APPLICATION REF

A006580091



DEVELOPMENT APPLICATION

Revisions A 29.07.2024 DEVELOPMENT APPLICATION CZ FORTESCUE STREET NORTH ELEVATION

Disclaimer: Rothe Lowman Property Pty. Ltd. retains all common law, statutory law and other rights including copyright and intellectual property rights in respect of this document. The recipient indemnifies Rothe Lowman Property Pty. Ltd. against all claims resulting from use of this document for any purpose other than its intended use, unauthorized changes or reuse of the document on other projects without the permission of Rothe Lowman Property Pty. Ltd. Under no circumstance shall transfer of this document be deemed a sale or constitute a transfer of the license to use this document. ABN 76 005 783 997

Project No 223117 Author CZ Scale: @ A3 1 : 400

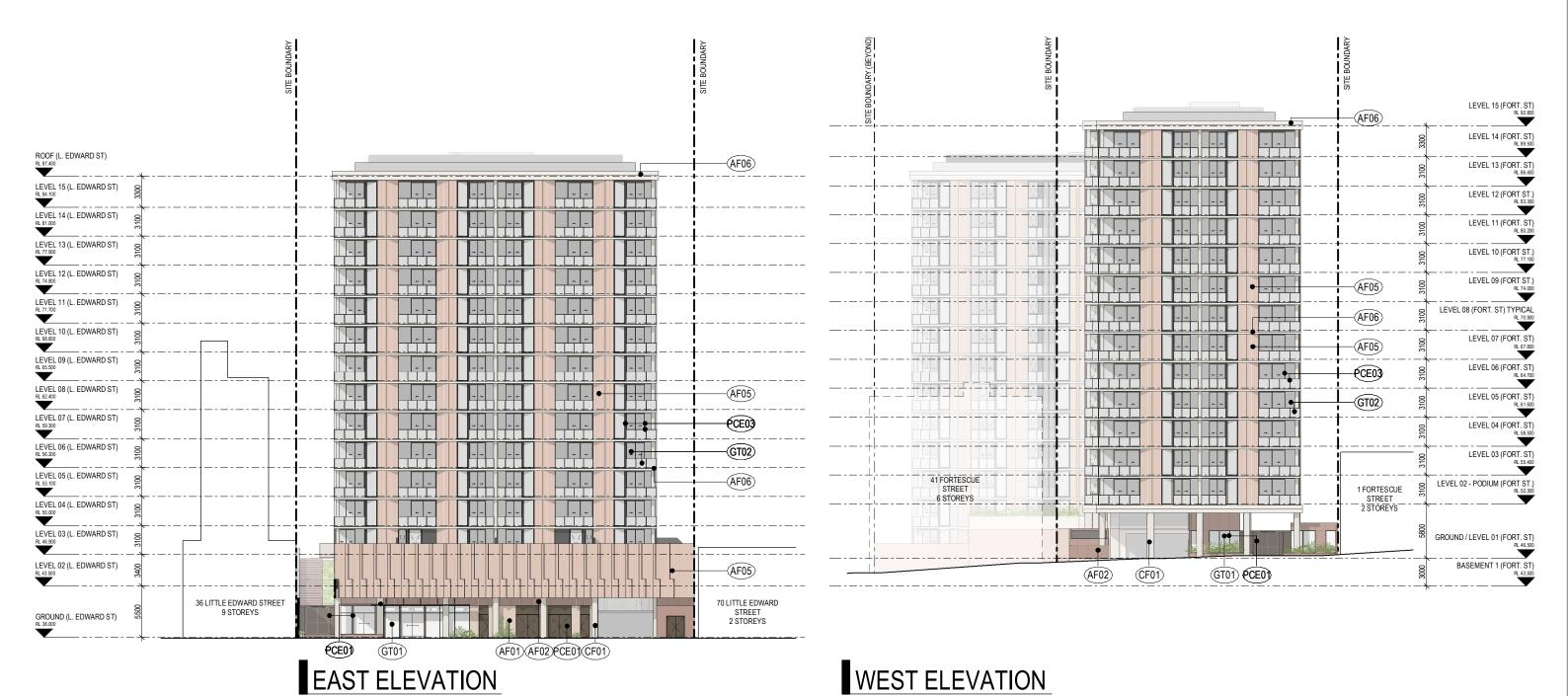
DA02.01

MATERIAL LEGEND					
AF01	APPLIED FINISH 01 - LIGHT	BAL01	BALUSTRADE TYPE 01 - PALISADE		
AF02	APPLIED FINISH 02 - DARK BROWN	BAL02	BALUSTRADE TYPE 02 - GLAZED		
AF03	APPLIED FINISH 03 - LIGHT GREY				
AF04	APPLIED FINISH 04 - MID GREY	SCR01	SCREEN FINISH TYPE 01 - PERFORATED SCREEN		
AF05	APPLIED FINISH 05 - LIGHT BROWN	SCR02	SCREEN FINISH TYPE 02 - HORIZONTAL SCREEN		
AF06	APPLIED FINISH 06 - WHITE				
		GT01	GLAZING TYPE 01 - CLEAR		
PCE01	POWDERCOAT TYPE 01 - BRONZE	GT02	GLAZING TYPE 02 - LIGHT GREY		
PCE02	POWDERCOAT TYPE 02 - LIGHT GREY				
PCE03	POWDERCOAT TYPE 03 - DARK GREY				

31/07/2024

APPLICATION REF

A006580091



DEVELOPMENT APPLICATION

FORTESCUE STREET A 29.07.2024 DEVELOPMENT APPLICATION CZ

EAST & WEST ELEVATION

Project No 223117 Author CZ Scale: @ A3 1 : 400

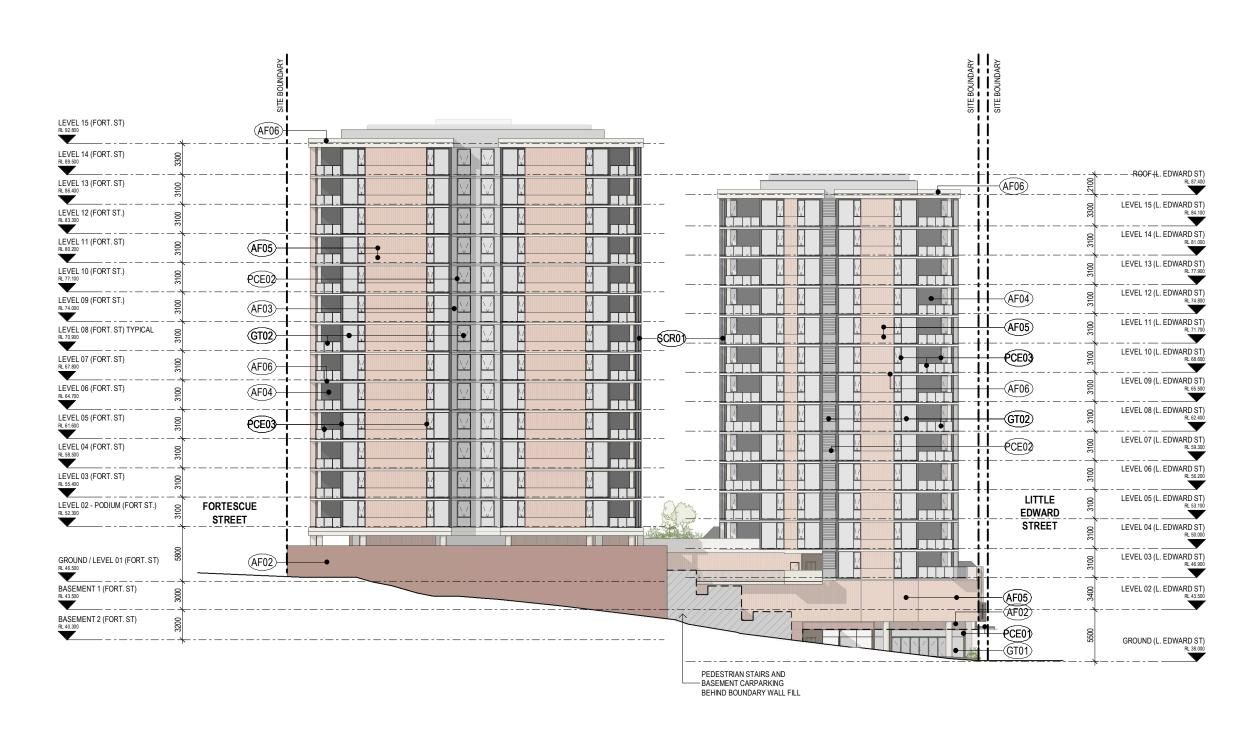
DA02.02

MATERIAL LEGEND					
AF01	APPLIED FINISH 01 - LIGHT	BAL01	BALUSTRADE TYPE 01 - PALISADE		
AF02	APPLIED FINISH 02 - DARK BROWN	BAL02	BALUSTRADE TYPE 02 - GLAZED		
AF03	APPLIED FINISH 03 - LIGHT GREY				
AF04	APPLIED FINISH 04 - MID GREY	SCR01	SCREEN FINISH TYPE 01 - PERFORATED SCREEN		
AF05	APPLIED FINISH 05 - LIGHT BROWN	SCR02	SCREEN FINISH TYPE 02 - HORIZONTAL SCREEN		
AF06	APPLIED FINISH 06 - WHITE				
		GT01	GLAZING TYPE 01 - CLEAR		
PCE01	POWDERCOAT TYPE 01 - BRONZE	GT02	GLAZING TYPE 02 - LIGHT GREY		
PCE02	POWDERCOAT TYPE 02 - LIGHT GREY				
PCE03	POWDERCOAT TYPE 03 - DARK GREY				

31/07/2024

APPLICATION REF

A006580091



DEVELOPMENT APPLICATION

Revisions A 29.07.2024 DEVELOPMENT APPLICATION CZ FORTESCUE STREET SOUTH ELEVATION

Project No 223117 Author CZ Scale: @ A3 1 : 400

DA02.03

MATERIAL LEGEND					
AF01	APPLIED FINISH 01 - LIGHT	BAL01	BALUSTRADE TYPE 01 - PALISADE		
AF02	APPLIED FINISH 02 - DARK BROWN	BAL02	BALUSTRADE TYPE 02 - GLAZED		
AF03	APPLIED FINISH 03 - LIGHT GREY				
AF04	APPLIED FINISH 04 - MID GREY	SCR01	SCREEN FINISH TYPE 01 - PERFORATED SCREEN		
AF05	APPLIED FINISH 05 - LIGHT BROWN	SCR02	SCREEN FINISH TYPE 02 - HORIZONTAL SCREEN		
AF06	APPLIED FINISH 06 - WHITE				
		GT01	GLAZING TYPE 01 - CLEAR		
PCE01	POWDERCOAT TYPE 01 - BRONZE	GT02	GLAZING TYPE 02 - LIGHT GREY		
PCE02	POWDERCOAT TYPE 02 - LIGHT GREY				
PCE03	POWDERCOAT TYPE 03 - DARK GREY				

31/07/2024

APPLICATION REF

A006580091

ROOF (L. EDWARD ST)

LEVEL 15 (L. EDWARD ST)

LEVEL 14 (L. EDWARD ST)

LEVEL 13 (L. EDWARD ST)

LEVEL 12 (L. EDWARD ST)

LEVEL 11 (L. EDWARD ST)

LEVEL 10 (L. EDWARD ST)

LEVEL 09 (L. EDWARD ST)

LEVEL 08 (L. EDWARD ST)

LEVEL 07 (L. EDWARD ST)

LEVEL 06 (L. EDWARD ST)

LEVEL 05 (L. EDWARD ST)

LEVEL 04 (L. EDWARD ST)

LEVEL 03 (L. EDWARD ST)

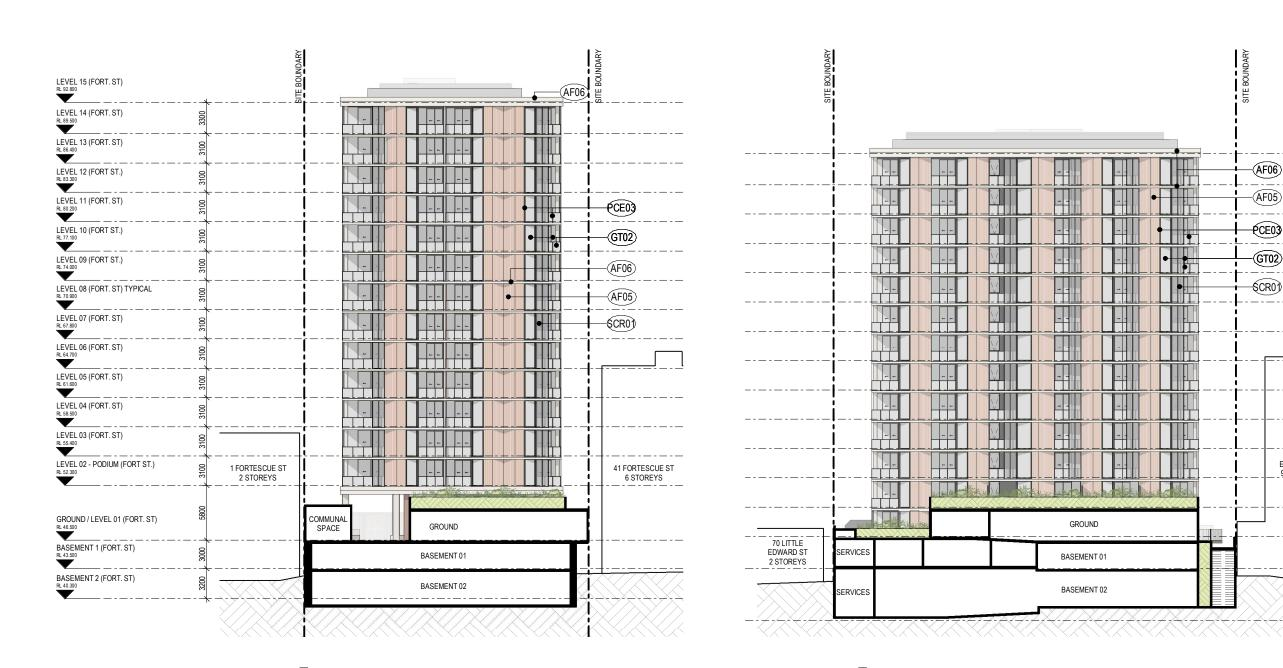
LEVEL 02 (L. EDWARD ST)

GROUND (L. EDWARD ST)

EDWARD ST

RL 56.200

RL 53.100



INTERNAL EAST ELEVATION

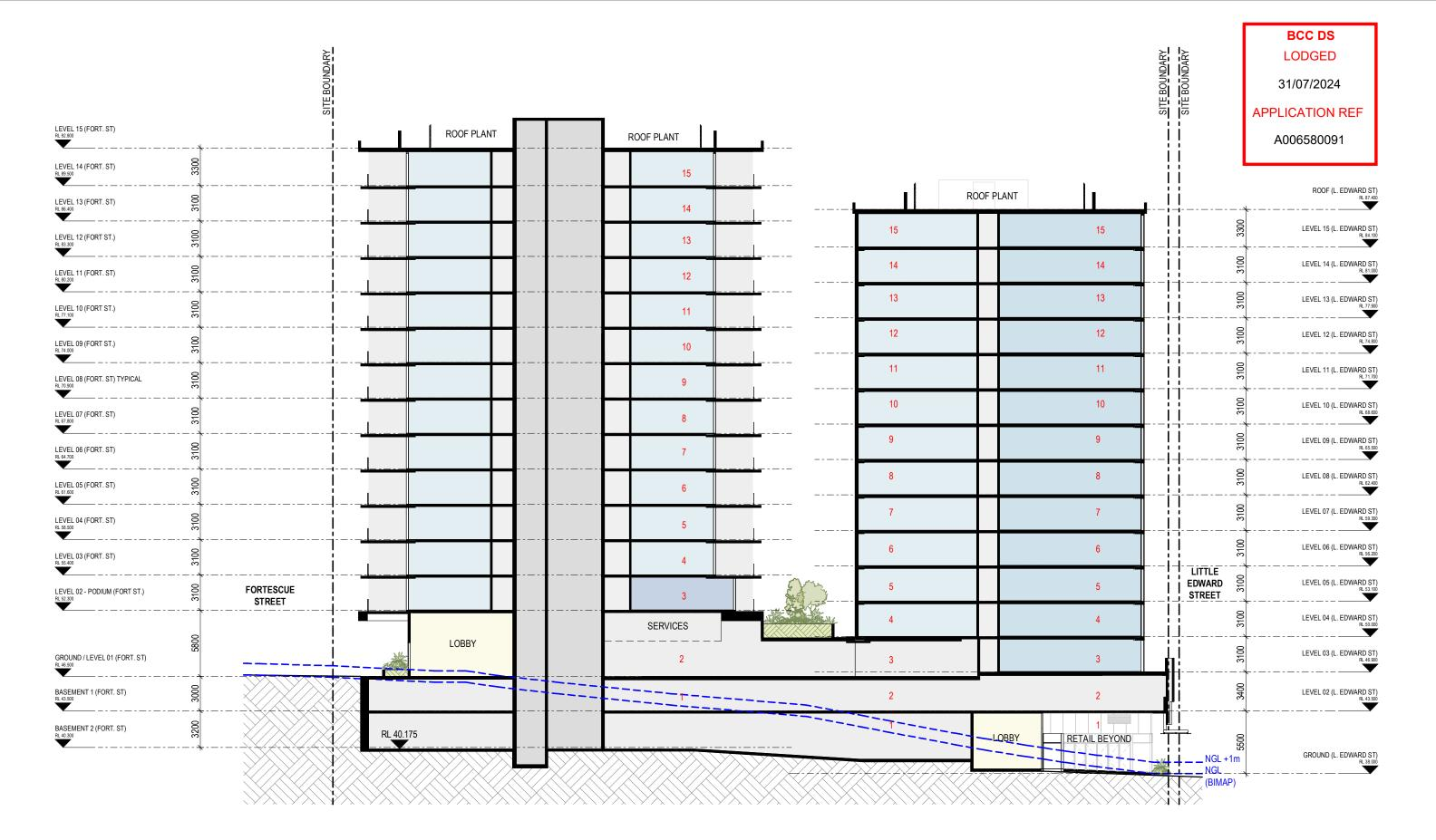
INTERNAL WEST ELEVATION

DEVELOPMENT APPLICATION

FORTESCUE STREET A 29.07.2024 DEVELOPMENT APPLICATION CZ

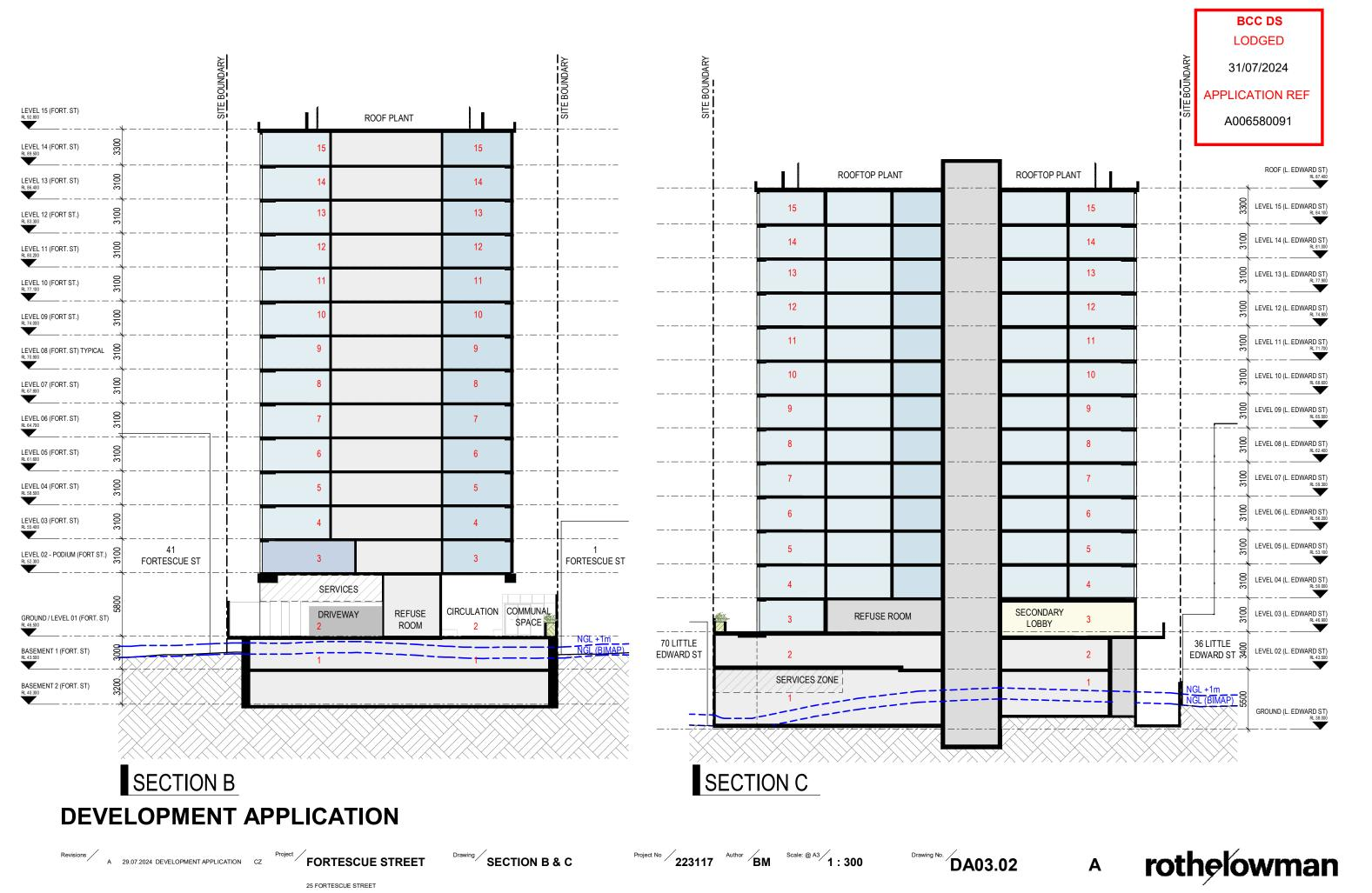
INTERNAL ELEVATIONS Project No 223117 Author CZ Scale: @ A3 1 : 400

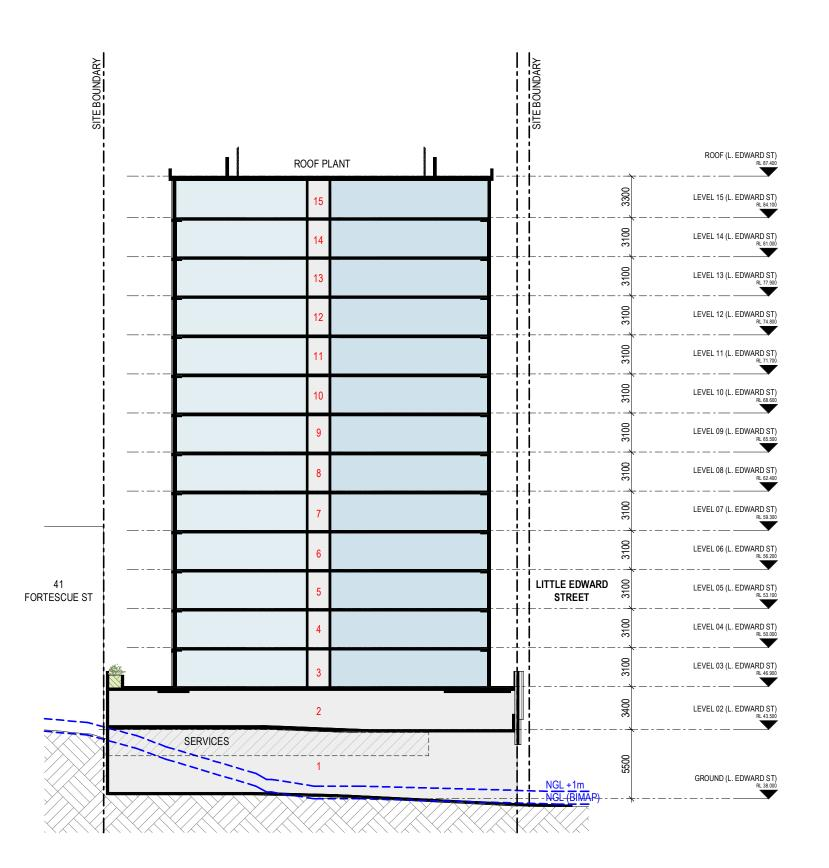
DA02.04



DEVELOPMENT APPLICATION

Revisions A 29.07.2024 DEVELOPMENT APPLICATION CZ Project FORTESCUE STREET SECTION A Project No 223117 BM Scale: @ A3 1 : 300 Drawing No. DA03.01 A rotherward Technology (Company No. DA03.01 A rotherward No. DA03.01 A rot





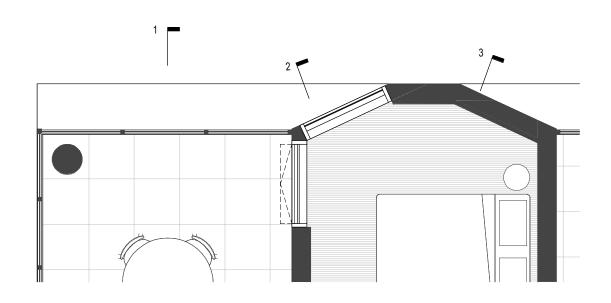
BCC DS LODGED 31/07/2024 APPLICATION REF

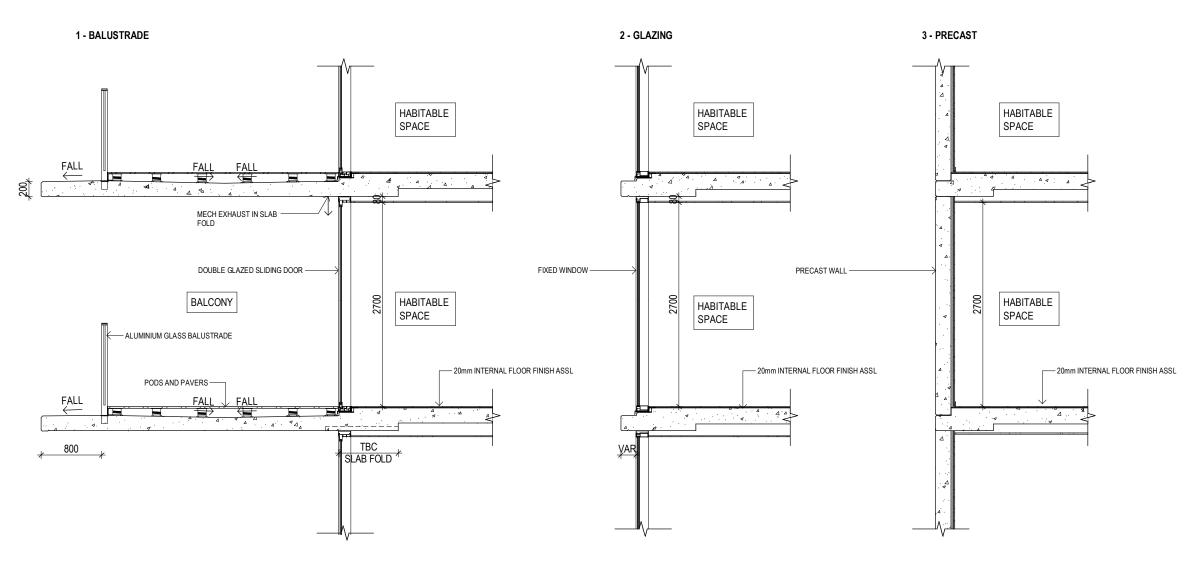
A006580091

DEVELOPMENT APPLICATION

Revisions A 29.07.2024 DEVELOPMENT APPLICATION CZ FORTESCUE STREET SECTION D Project No 223117 BM Scale: @ A3 1:300 Drawing No. DA03.03

BCC DS LODGED 31/07/2024 APPLICATION REF A006580091





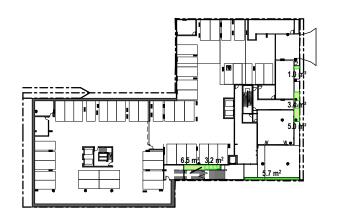
DEVELOPMENT APPLICATION

Revisions A 29.07.2024 DEVELOPMENT APPLICATION CZ Project FORTESCUE STREET TYPICAL FACADE SECTIONS

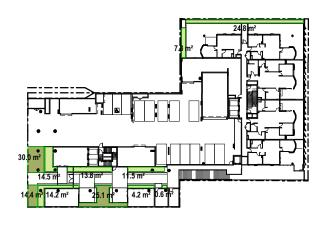
Project No 223117 Author CZ Scale: @ A3 1:50

DA04.01

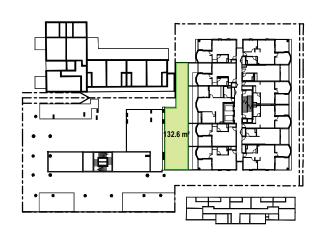
A rothelowman



LANDSCAPING - GROUND / LEVEL 01 (L. EDWARD ST)



LANDSCAPING - GROUND / LEVEL 01 (FORT. ST)



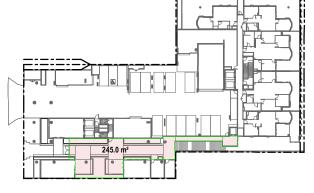
LEVEL 04 (L. EDWARD ST)



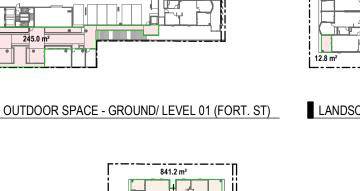
LANDSCAPED OUTDOOR SPACE - LEVEL 8 (FORT ST.) (TYPICAL)



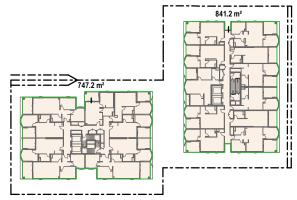
LANDSCAPED OUTDOOR SPACE - GROUND (L. EDWARD ST)



LANDSCAPED OUTDOOR SPACE - GROUND/ LEVEL 01 (FORT. ST)



COMMUNAL OPEN SPACE - GROUND / LEVEL 01 (FORT. ST)



SITE COVER - LEVEL 8 (FORT ST.) (TYPICAL)

LANDSCAPING AREA CATEGORY **AREA** DEEP PLANTING 69.5 m² SOFT LANDSCAPING 248.9 m²

LANDSCAPED OUTDOOR SPACE					
AREA CATEGORY AREA SITE %					
COMMUNAL TERRACE 1157.3 m ² 43%					

OUTDOOR SPACE DOES NOT INCLUDE SPACES WHERE MORE THAN 70% OF THE PERIMETER IS ENCOSED, OR BALCONIES THAT ARE LESS THAN 12M²

% OF AREA CALCULATED USING ORIGINAL SITE AREA

COMMUNAL OPEN SPACE					
LEVEL AREA % SITE					
GROUND / LEVEL 01 (FORT. ST) 343.4 m ² 12.9%					

SITE COVER				
LEVEL	AREA	% SITE COVER		
LEVEL 08 (FORT. ST) TYPICAL	1588.4 m²	59.6%		

ORIGINAL SITE AREA = 2,666m² 60% SITE COVER = 1,600m²

% OF AREA CALCULATED USING ORIGINAL SITE AREA

BCC SITE COVERAGE DEFINITION:

THE PORTION OF THE SITE THAT WILL BE COVERED BY A BUILDING OR STRUCTURE, MEASURED TO ITS OUTERMOST PROJECTION, AFTER THE DEVELOPMENT IS CARRIED OUT, OTHER THAN A BUILDING OR STRUCTURE, OR PART OF A BUILDING OR STRUCTURE, THAT IS:

- IN A LANDSCAPED OR OPEN SPACE AREA, INCLUDING, FOR EXAMPLE, A GAZEBO OR SHADE STRUCTURE; OR
- A BASEMENT THAT IS COMPLETELY BELOW GROUND LEVEL AND USED FOR CAR PARKING: OR
- THE EAVES OF A BUILDING; OR
- A SUN SHADE

BCC DS LODGED 31/07/2024 **APPLICATION REF** A006580091

DEVELOPMENT APPLICATION

Revisions A 29.07.2024 DEVELOPMENT APPLICATION CZ **FORTESCUE STREET** COMMUNAL AMENITY, **LANDSCAPING & SITE** COVER

Project No 223117 Author CZ Scale: @ A3 1 : 1000

DA06.10

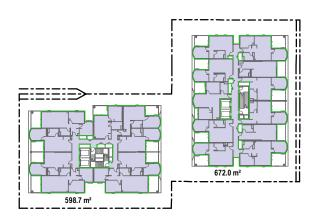












GFA - LEVEL 08 (FORT ST.) (TYPICAL)

GROSS FLOOR AREA	
LEVEL	AREA
GROUND (L. EDWARD ST)	87.9 m²
LEVEL 08 (FORT. ST) TYPICAL	1270.7 m²

BCC GROSS FLOOR AREA DEFINITION:

FOR A BUILDING, THE TOTAL FLOOR AREA OF ALL STOREYS OF A BUILDING, MEASURED FROM THE OUTSIDE OF THE EXTERNAL WALLS AND THE CENTRE OF ANY COMMON WALLS OF THE BUILDING, OTHER THAN AREAS USED FOR:

- (A) BUILDING SERVICES, PLANT OR EQUIPMENT; OR
- (B) ACCESS BETWEEN LEVELS; OR
- (C) GROUND FLOOR PUBLIC LOBBY; OR
- (D) A MALL; OR
- (E) PARKING, LOADING AND MANOEUVERING OF VEHICLES; OR
- (F) UNENCLOSED PRIVATE BALCONIES WHETHER ROOFED OR NOT.

BCC DS LODGED

31/07/2024

APPLICATION REF

A006580091

DEVELOPMENT APPLICATION

Revisions A 29.07.2024 DEVELOPMENT APPLICATION CZ FORTESCUE STREET Drawing GFA

Project No 223117 Author CZ Scale: @ A3 1:1000

DA06.11



